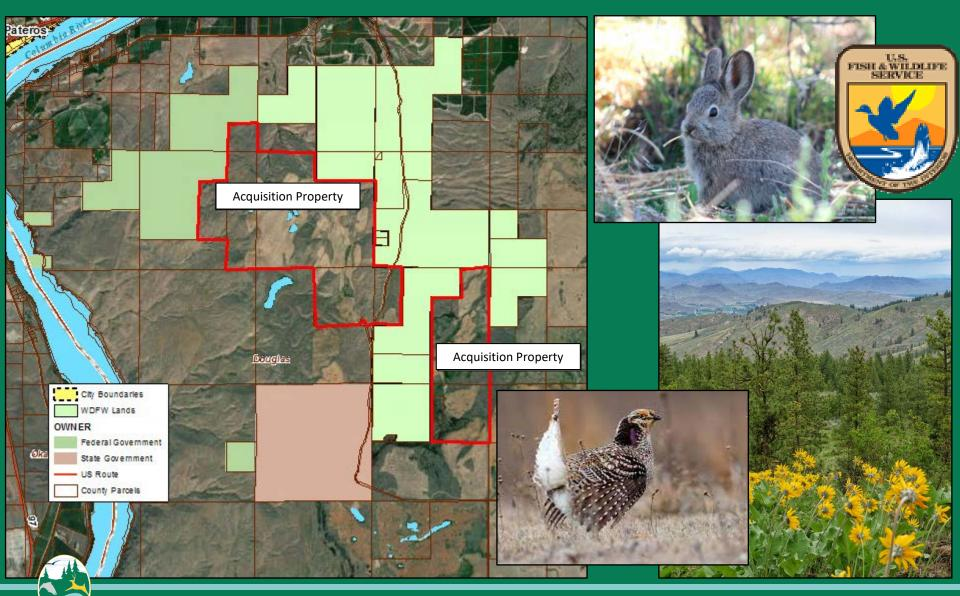
Land Transactions Update

Karen Edwards Real Estate Manager, Wildlife Program



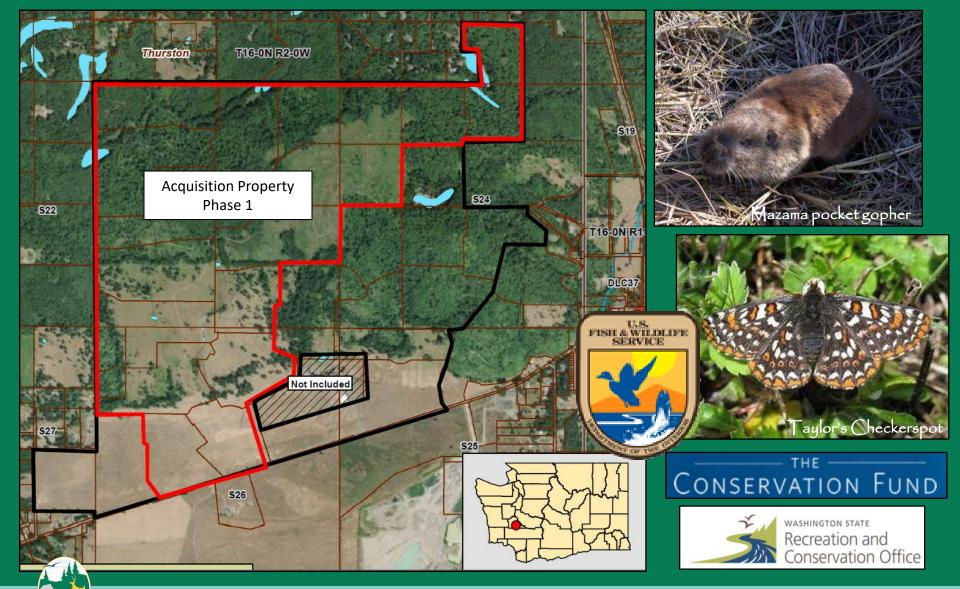
Acquisition – Wells WLA/Central Ferry Canyon Unit 1,513(+/-) Acres – Douglas County, Region 2



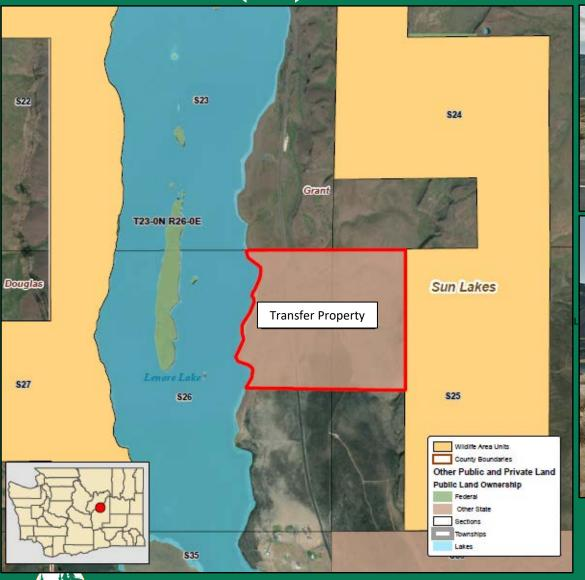
Acquisition – Nemah Water Access Area 94(+/-) Acres – Grays Harbor County, Region 6



Acquisition – Scatter Creek WLA/Violet Prairie Unit 1,035(+/-) Acres – Thurston County, Region 6



Transfer – Columbia Basin WLA/Sun Lakes Unit 174(+/-) Acres – Grant County, Region 2





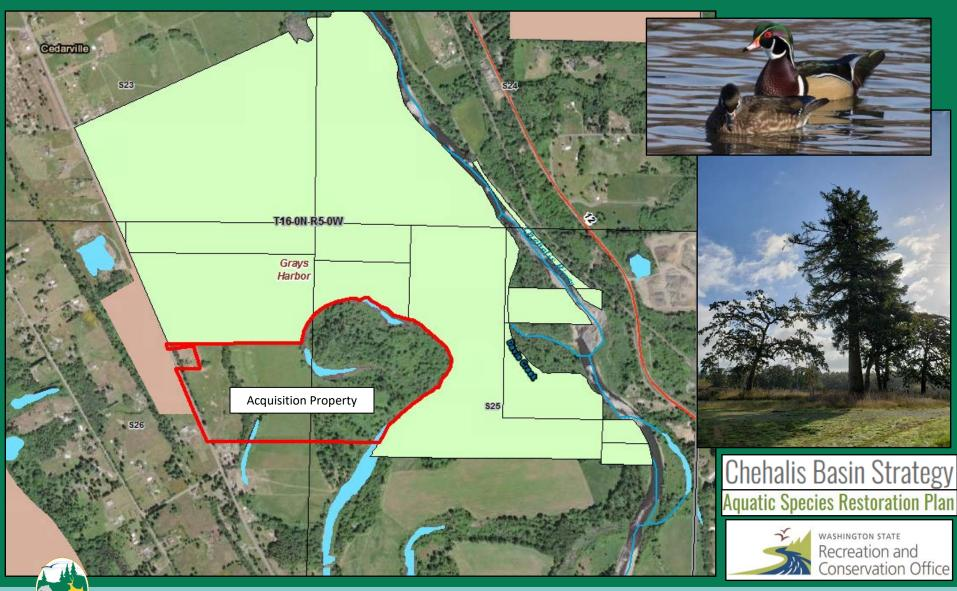




Acquisition – Martha Lake Water Access Area 129(+/-) Acres – Grant County, Region 2



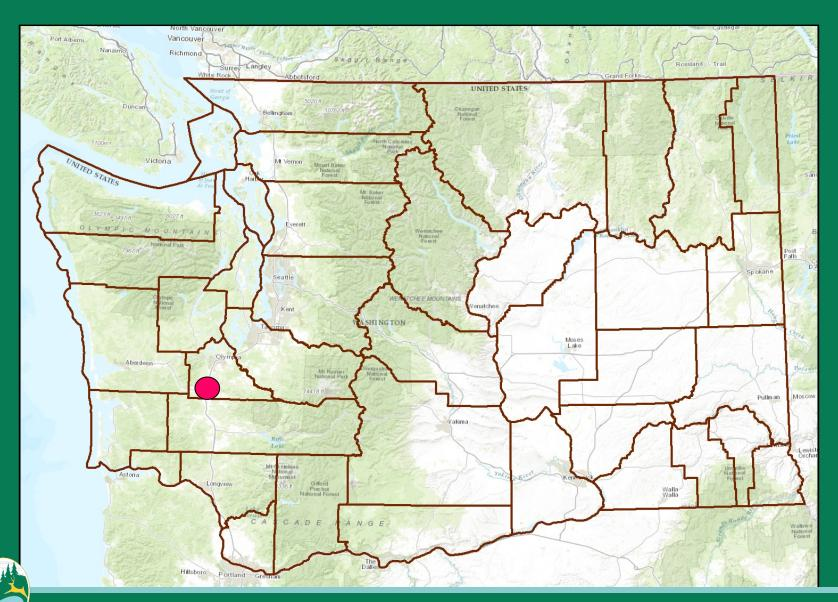
Acquisition – Scatter Creek WLA/Davis Creek Unit 94(+/-) Acres – Grays Harbor County, Region 6

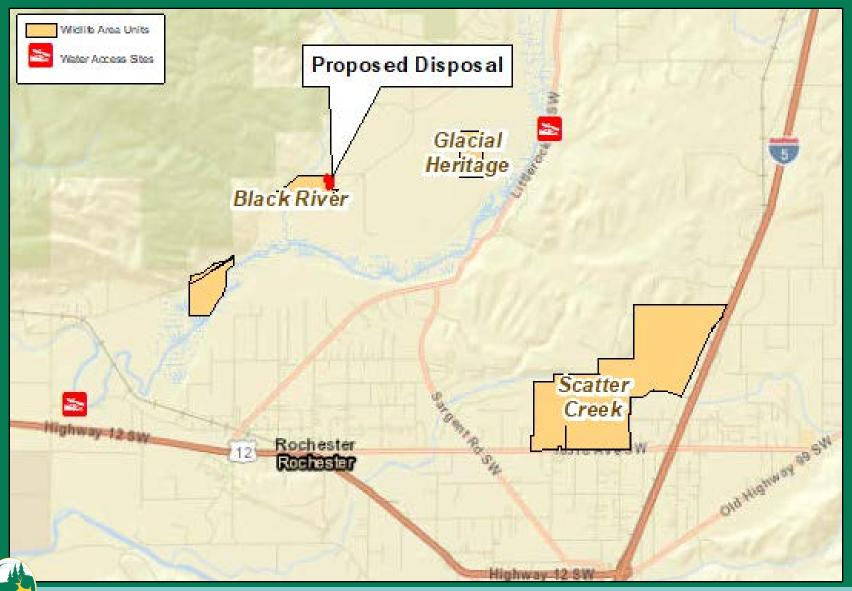


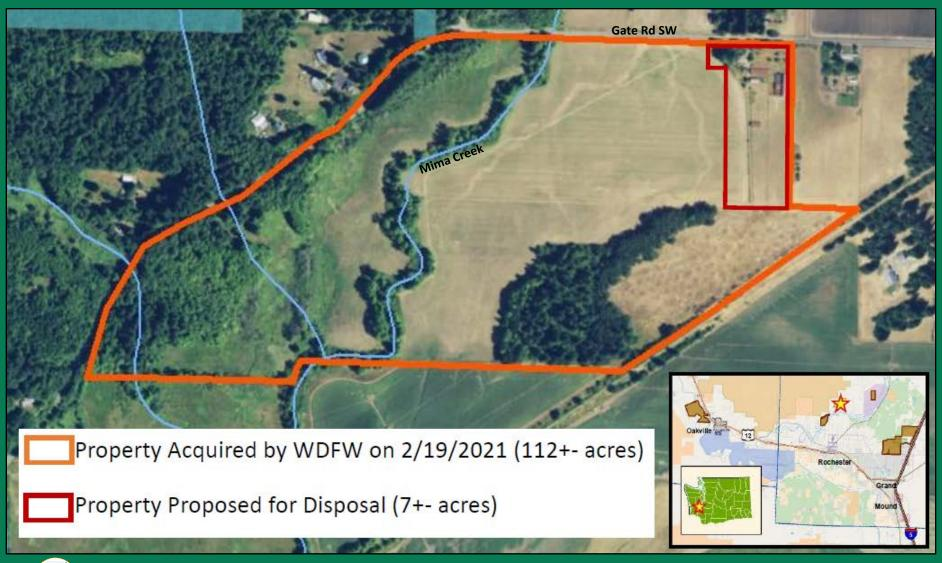
Land Transaction

Karen Edwards Real Estate Manager, Wildlife Program
























Ag Bldg #3





