

## Snohomish Estuary Project Prioritization





#### Ţ

#### Advisory Group Members

Name	Affiliation
Grant Moen	City of Everett
Jim Shannon	Hart Crowser
Josh Chamberlin	NOAA
Mike Rustay	Snohomish County
Frank Leonetti	Snohomish County
Scott Moore	Snohomish County
Lisa Tario	Snohomish County
Kye Iris	Snohomish County
Sharon Swan	Snohomish County
Gretchen Glaub	Snohomish County: Snohomish Basin Lead Entity

Name	Affiliation
Kurt Nelson	Tulalip Tribes
Morgan Ruff	Tulalip Tribes
Brett Shattuck	Tulalip Tribes
Colin Wahl	Tulalip Tribes
CK Eidem	Ducks Unlimited
Matt Baerwalde	Snoqualmie Tribe
Molly Bogeberg	The Nature Conservancy
RaeLynn Asah	Puget Sound Energy
Karen Worcester	Puget Sound Energy
Patrick Robinson	Puget Sound Energy
Eliza McGovern	WSDOT

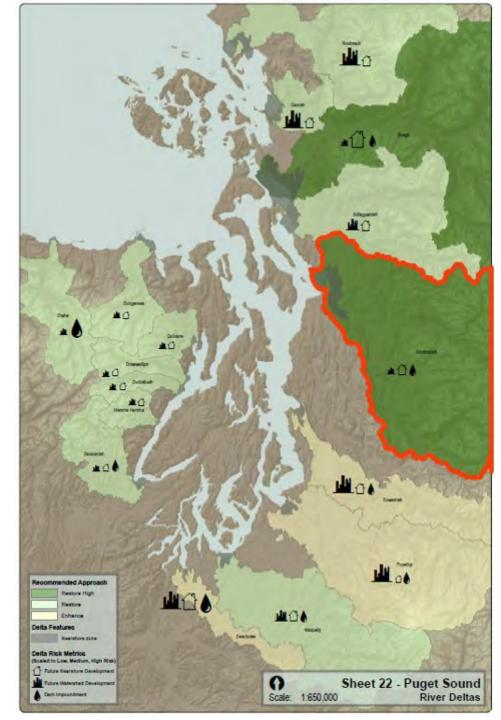
# The Snohomish delta is significant at a Puget Sound and nation-wide scale.

**2<sup>nd</sup> largest watershed** in Puget Sound – 1,856 square miles.

1 of only 2 deltas that PSNERP Strategies Report recommends as "High Priority Restore".

25-50% of coho in Puget Sound come from the Snohomish.

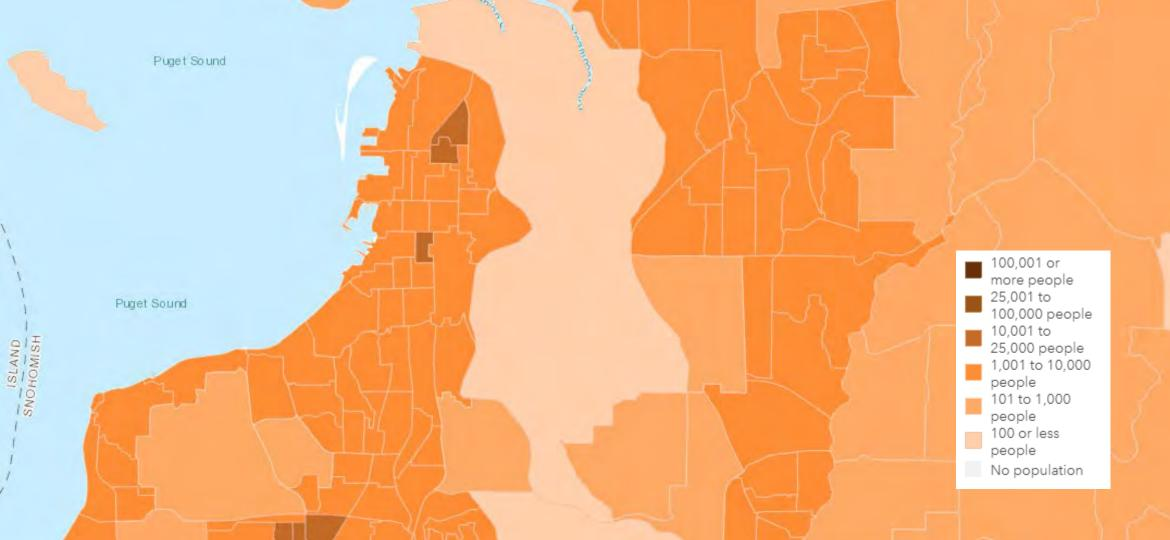
1 of 7 Resilient Lands and Waters designated nationwide by Obama Administration.



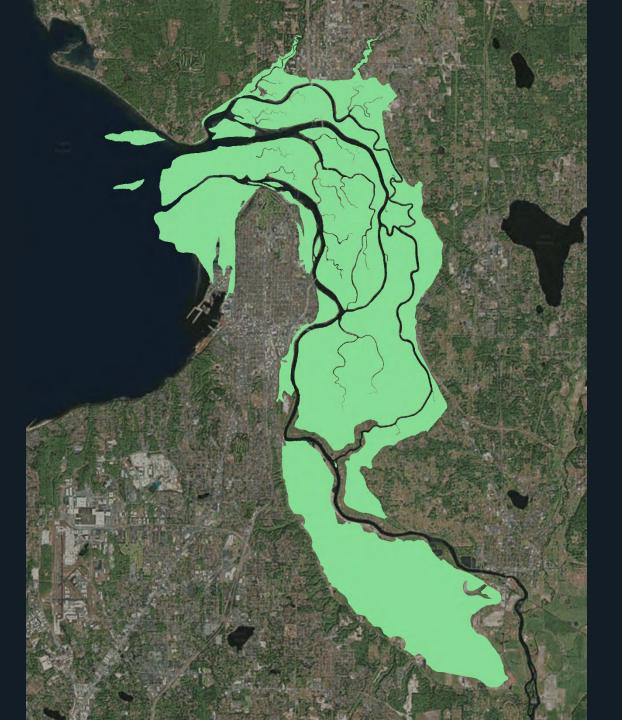


Tulalip Bay

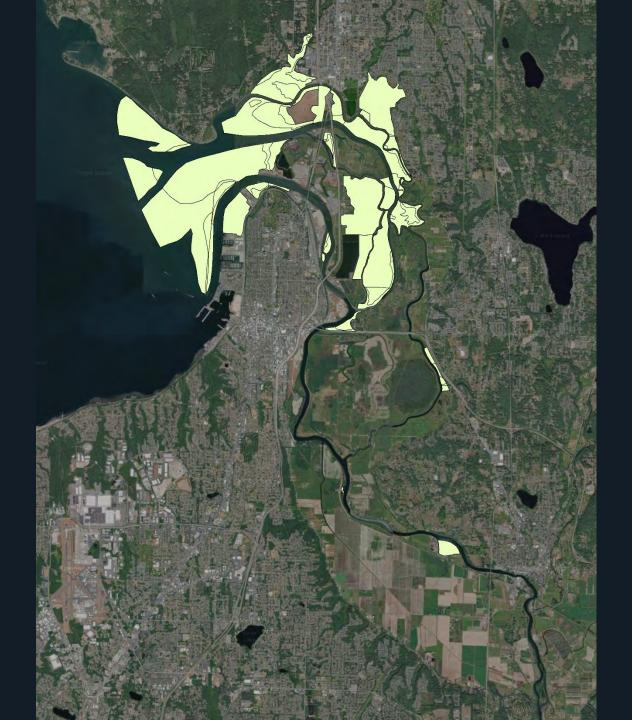
## The Snohomish delta is highly populated.



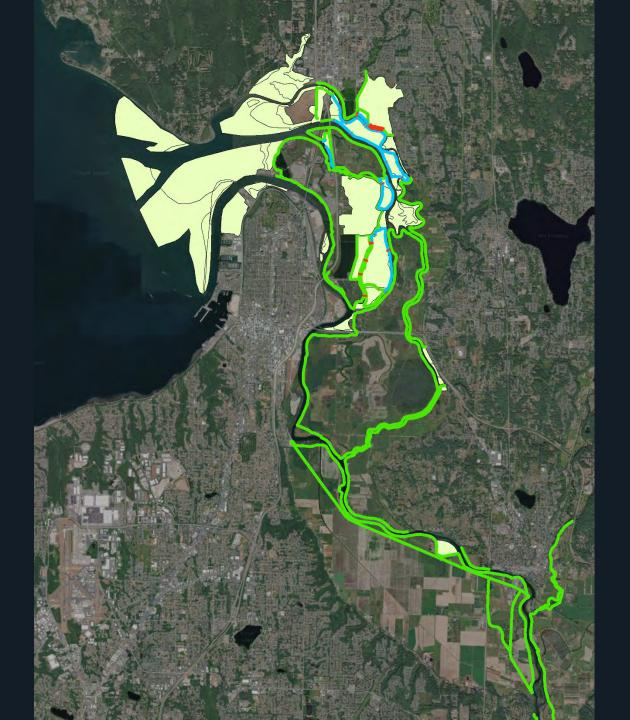
## Ecosystem processes are degraded.



## Ecosystem processes are degraded.



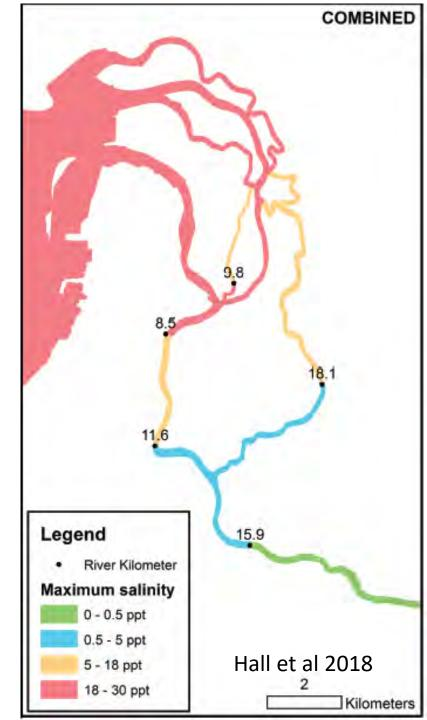
## Ecosystem processes are degraded.



# Tidal wetlands have been lost at varying degrees by category.

Tidal Wetland	Historic Area (sq km)	Current Area (sq km)	Change
Tidal Freshwater	53.07	5.18	Loss (-90% Area)
<b>Oligohaline Transition</b>	13.13	0	Loss (-100% Area)
Estuarine Mixing	9.5	2.95	Loss (-69% Area)
Euryhaline Unvegetated	d 8.95	10.2	Gain <mark>(1</mark> 4% Area)
Totals	84.65	18.3	

Simensted et al 2011-01.



### But there is hope...

...though Chinook are at less than 10% of historic populations.



Many estuary projects have been completed or designed in the last 20 years.

Note that they are in the lower delta, high salinity.

There is momentum and opportunity to keep doing estuary restoration projects:



Sustainable Lands Strategy and other watershed forums provide productive operating environment.

Public land ownership in historic river delta.

Robust monitoring program (NOAA, Tulalip Tribes, Snohomish County, USGS).

### But...we don't know what the next big project will be.



No new projects are underway.

It takes 5-20 years to complete a large project from start to finish.

Snohomish County and Washington state are facing budget cuts – partnership is more important than ever for restoration.

## Project Purpose: Queue up the next large estuary project in the Snohomish delta.

**City of Everett** 

Property boundary lines are approximate.

Spencer Island

North Tip Ebey Island

#### **Diking District 6**

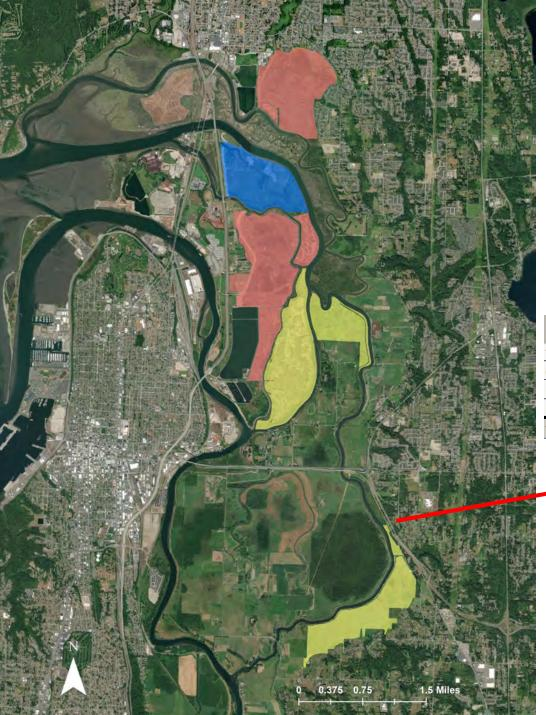
Approach:

Investigate a broad area of public land where previous feasibility studies and monitoring efforts identify potential for significant ecosystem restoration.

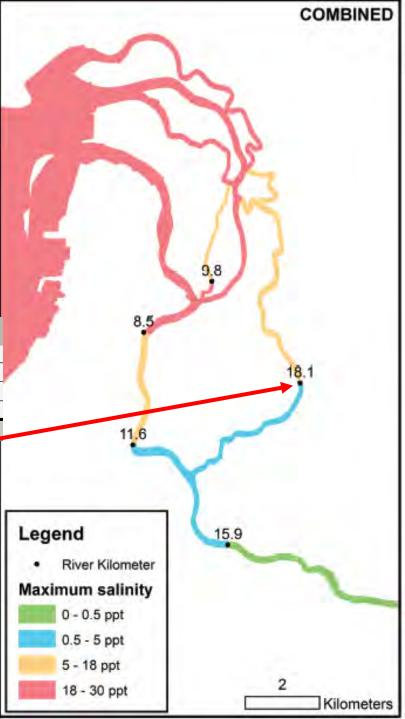
Google Earth

3000 ft

Almost 1000 acres of WDFW/County Land



Tidal Wetland	Historic Area (sq km)	Current Area (sq km)	Change
Tidal Freshwater	53.07	5.18	Loss (-90% Area)
Oligohaline Transition	13.13	0	Loss (-100% Area)
Estuarine Mixing	9.5	2.95	Loss (-69% Area)
Euryhaline Unvegetated	8.95	10.2	Gain (14% Area)
Totals	84.65	18.3	




### Purpose:

Broad support for the next large estuary project

• Which one is the closest to being ready, has the easiest hurdles to overcome?

Prioritized list of projects considered


Use prioritization report to secure funding for feasibility/design

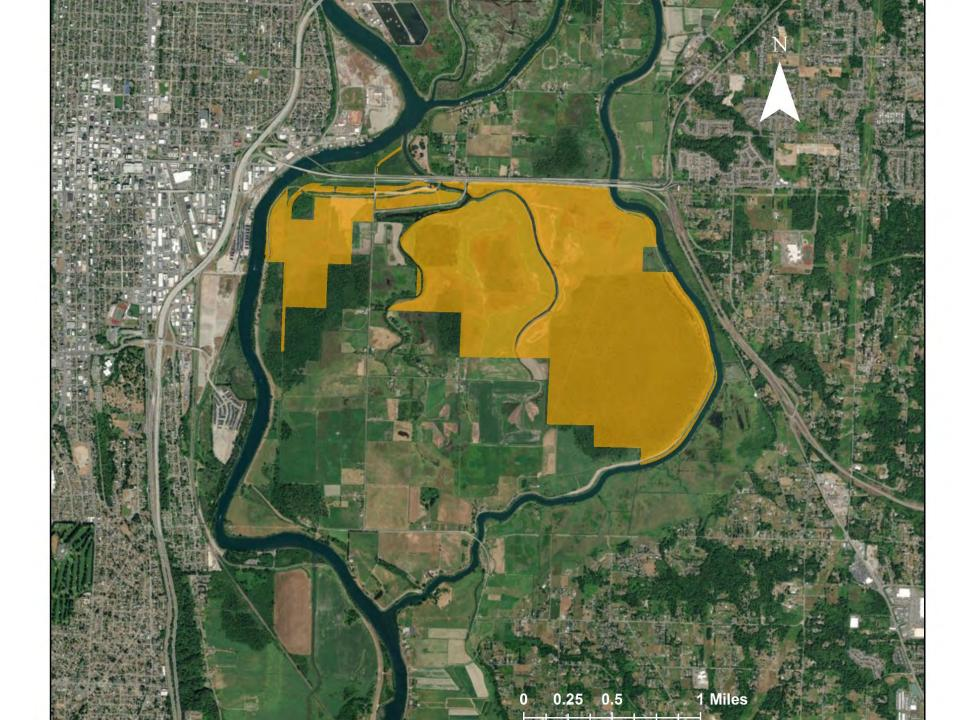


## Scope:

- Snohomish River estuary
  - Spencer Island
  - DD6
  - North tip of Ebey

#### Are we missing anything?







## Sideboards Funding Public Property



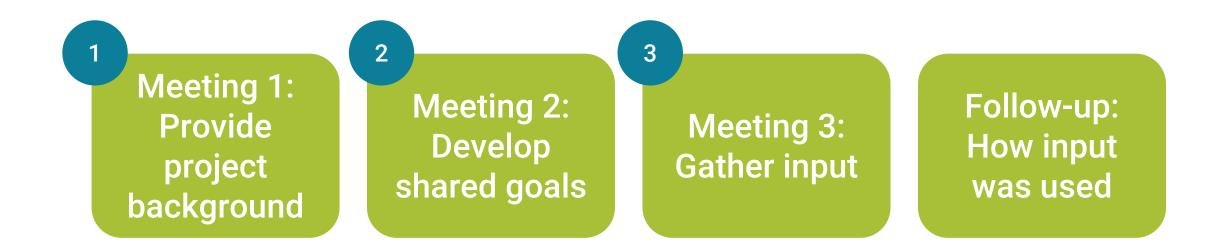
## Snohomish Prioritization Schedule

Ţ

Task	Q2 2020	Q3 2020	Q4 2020	Q1 2021	Q2 2021	Q3 2021	Q4 2021	Q1 2022	Q2 2022
Snohomish Estuary Planning & Prioritization Meetings (3 meetings)	Prep		Meetings Dec- Mar						
Estuary Prioritization Report				Begin comp Ap	olete				

### **Snohomish River Delta Estuary Planning & Prioritization**

#### **Advisory Group Meetings**



#### F

## Meeting 1: Provide project background

#### Ę

2

## Meeting 2: Develop Shared Goals

3

## Meeting 3: Gather Input

#### F

## Follow-Up: How Input Was Used

## Questions?

