

WDFW Conservation Tools

Regulatory

- Hydraulic Project Approvals (HPA)
- State Environmental Policy Act (SEPA)

Land Use Planning Assistance

- Critical Area Ordinance development (GMA)
- Voluntary Stewardship Program (Ruckelshaus)
- > Priority Habitats and Species Databases
- > Conservation Opportunity Framework

Private Lands Partnerships


- > Land Owner Incentive Programs
- > Coordinated Resource Management Plans

Real Property Management and Transactions

- Fee Title Acquisition
- Conservation Easements



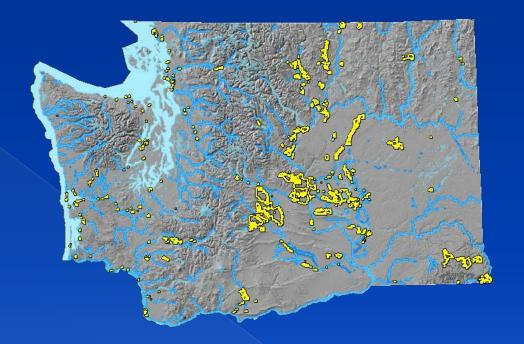
Started with Sinlahekin in 1939 75th Anniversary in 2014





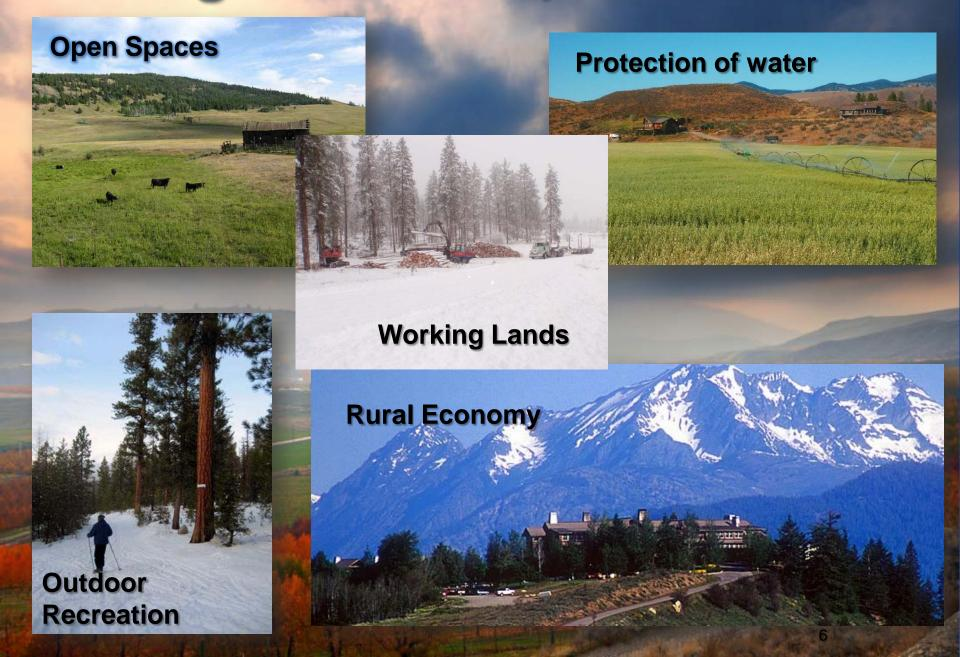
WDFW Lands

- Wildlife Areas = ~900,000acres
 - > ~2% of the State
 - > Open 365 days/ year
 - > Four million visitors/ year
- Boat launch/Water AccessSites = 700
 - Five times that owned by State Parks and DNR combined
 - The highest number of access sites owned in the nation by a state fish and wildlife agency





Strengthen common, shared values



WDFW Acquisitions

- RCW 77.12.037 Acquisition, Use and Management of Property
- RCW 77.12.210 Management and Sale
- RCW 77.12.220 Acquisition and Transfer of Property

Agency Policy and Procedure

- Purchasing Lands (POL and PRO 6011)
- Acquiring and disposing of Property (POL 6010)


Lands 20/20 Evaluation

Internal Review

- Lands EMT Subcommittee
- Technical review grant compatibility assessment
- Director's Office review

External Review

- Coordination with local governments, communities and NGO's
- FWC review and comment (web based)
- Public review and comment (web based)



Conservation Partners

Recreation & Conservation Funding Board

Trust for Public Lands
Local Land Trusts
Conservation Northwest
The Nature Conservancy
Mule Deer Foundation
Duke Foundation
US Fish & Wildlife Service
US Forest Service

DNR

State Parks

BLM

Private landowners.











TRUST

PUBLIC

LAND

onservation

Northwest

Keeping the Northwest Wild

WASHINGTON STATE

Recreation and

Conservation Office







ANDS 20

Considerations

- Budget Outlook
- Reduced Grant Funding Levels
- Reduced Work Force
- Staff Workloads

FILTER 1

- WWRP proposals
 - > Phased project
 - Previously submitted not funded, and meets criteria in Filter 2 & 3
- New or previously unfunded proposal
 - > Meet criteria in Filter 2 & 3

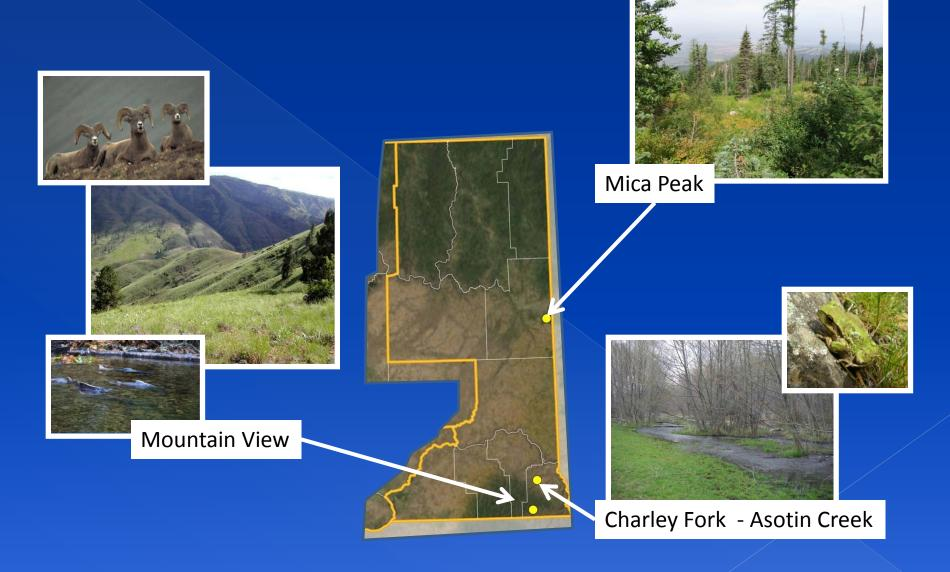
FILTER 2

- Species Emphasis
 - State and/or federally listed species, priority recreational/commercial species
- Ecological Systems
 - > Conserve full range of ecological systems
- Important Landscapes for Connectivity

FILTER 3

- Species or habitat type is not adequately protected
- Acquisition/easements appropriate tool
- Land is in relatively good condition
- Coordination with local governments





Methow


Bridge 1 – Methow River Access



Dryden Water Access



Okanogan – Similkameen



Ephrata Lake

13

Heart of the Cascade - Teanaway



Big Horn - Yakima River Access


Rattlesnake Mt



Pine Canyon







14





Next Steps

- FWC review and comments
- Public review and comments
- State Land Acquisition Coordination Forum Presentation
- Apply for grant and other funding sources
- Work with local governments and partners

Public Review Website Information









Public Review Website Questionnaire

