Agenda Item 8

WAC 232-28-288 Fall black bear seasons and regulations

&

WAC 232-28-286 Spring Black Bear Seasons and Regulations

Information is subject to changes and amendments over time

Black Bear Population Status



Information is subject to changes and amendments over time

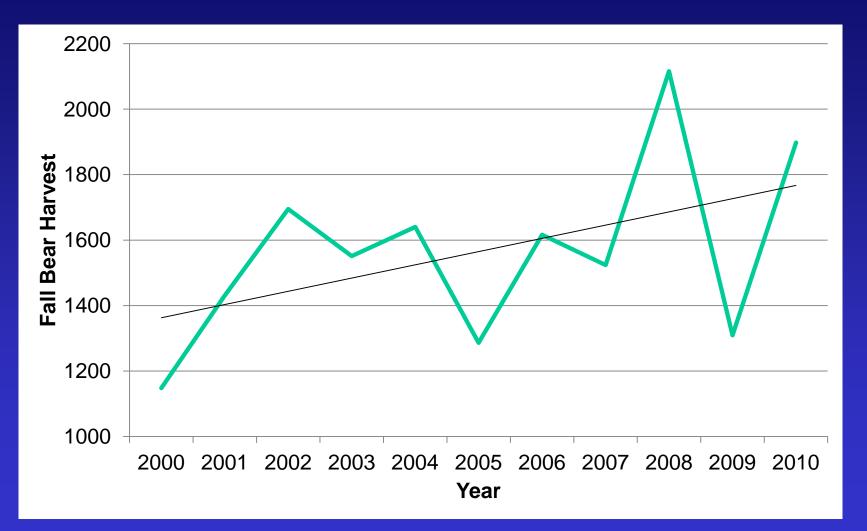
Game Management Plan Objective 58

 Provide recreational hunting opportunities to annually harvest at least 800-1,200 bears statewide, while at the same time maintaining a sustainable bear population in each BBMU

	Harvest			
Parameter	Liberalize	Acceptable	Restrict	
% Females in harvest	< 35%	35-39%	> 39%	
Median age of harvested females	> 6 years	5-6 years	< 5 years	
Median age of harvested males	> 4 years	2-4 years	< 2 years	

Information is subject to changes and amendments over time

Statewide Fall Bear Harvest




Information is subject to changes and amendments over time

Statewide Bear Hunting Stats

			Total	# of	%	# Hunter	# Days
Year	Male	Female	Harvest	Hunters	Success	Days	per kill
1996	951	359	1,310	12,868	10%	104,431	80
1997	546	298	844	11,060	8%	97,426	115
1998	1,157	645	1,802	20,891	9%	216,456	120
1999	757	349	1,106	37,033	3%	481,319	435
2000	777	371	1,148	37,401	3%	296,849	259
2001	919	512	1,431	25,141	6%	230,431	161
2002	800	427	1,227	24,844	7%	219,428	127
2003	989	583	1,556	22,510	7%	192,544	123
2004	1,093	561	1,654	21,573	8%	186,626	113
2005	940	333	1,333	20,724	6%	172,527	129
2006	1,061	581	1,642	21,801	8%	168,237	103
2007	1,096	489	1,585	23,667	7%	168,237	106
2008	1,450	758	2,208	26,347	8%	215,032	102
2009	931	465	1,396	23,767	6%	192,347	147
2010	1,254	718	1,972	24,118	8%	185,389	98
5-year Ave	1,158	602	1,761	23,940	7%	185,848	111

Black bear Management Units

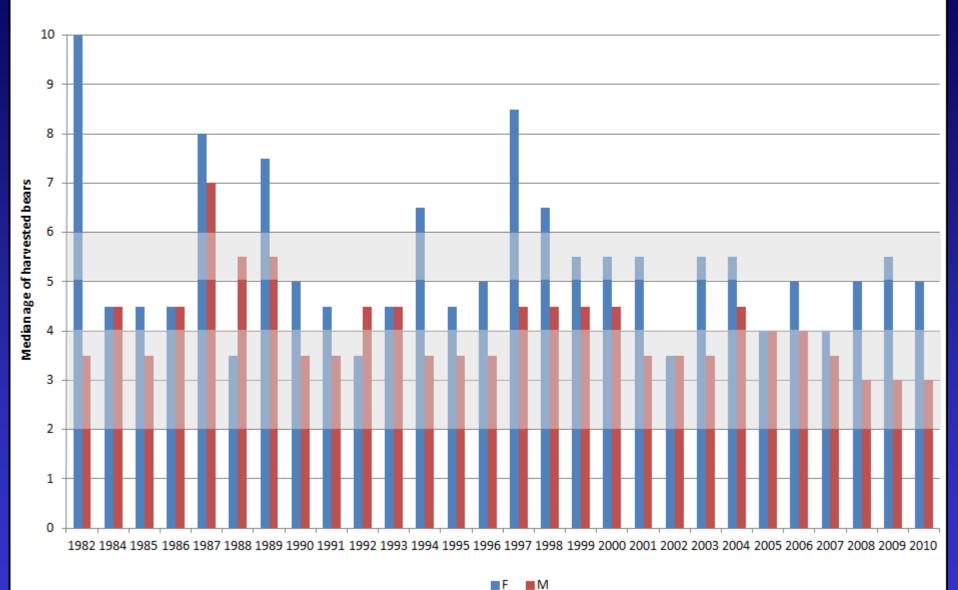


Information is subject to changes and amendments over time

Percent Female in Harvest

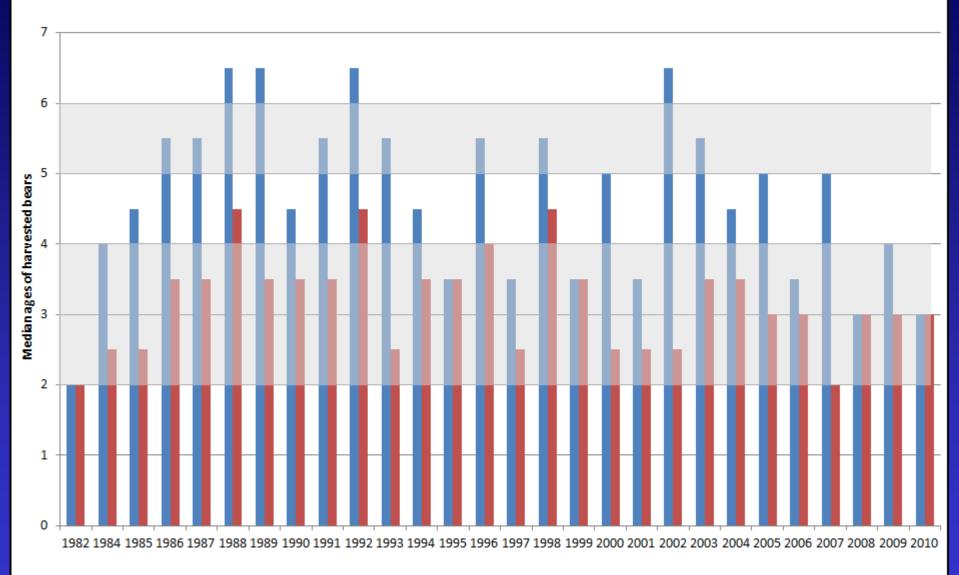
	% Female in total fall harvest		
BBMU	2005-2007 Ave	2008-2010 Ave	
Coastal	30.3	32.7	
Puget Sound			
North Cascades	28.9	33.2	
South Cascades	31.3	35.2	
Okanogan	30.1	30.1	
East Cascades	33.3	35.7	
Northeastern	34.3	33.4	
Blue Mtns	28.5	36.0	
Columbia Basin			

Coastal BBMU



Information is subject to changes and amendments over time

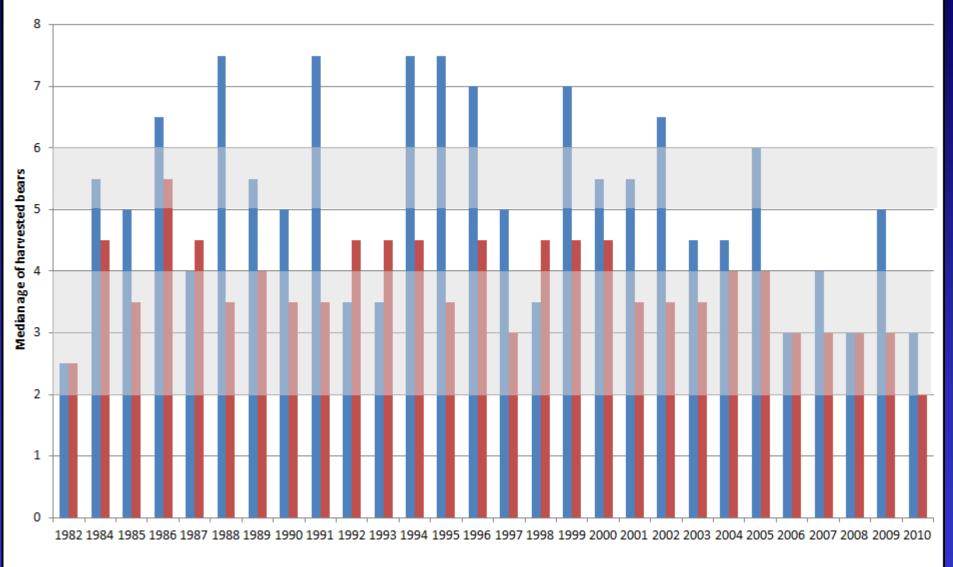
Northeastern BBMU



F M

Information is subject to changes and amendments over time

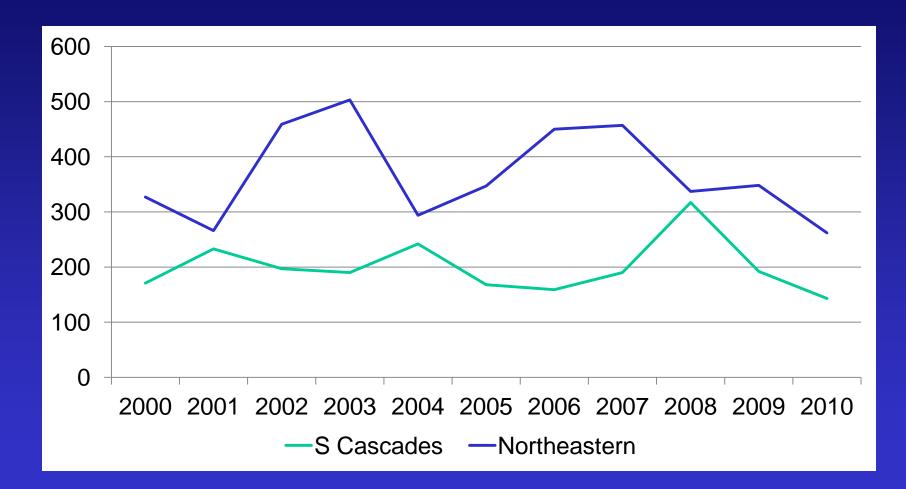
South Cascades BBMU



F M

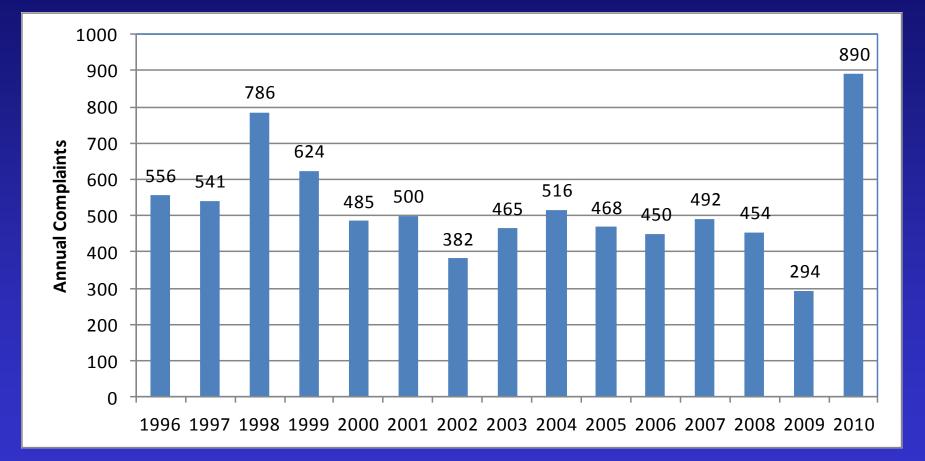
Information is subject to changes and amendments over time

Fall Bear Harvest



Information is subject to changes and amendments over time

Confirmed Bear Complaints



Information is subject to changes and amendments over time

Recommendation Status quo

Fall Black Bear

Hunt Zone	Hunt Dates	Hunt Area GMUs			
Coastal	Aug. 1-Nov. 15	GMUs 501, 504, 506, 530, 601, 602, 603, 607-621, 636-651, 658-663, 672-684			
Puget Sound	Aug. 1-Nov. 15	GMUs 407, 410, 454, 624, 627, 633, 652, 666, 667			
North Cascades	Aug. 1-Nov. 15	GMUs 418-450, 460			
South Cascades	Aug. 18-Nov. 15	GMUs 466, 485*, 503, 505, 510-520, 524, 550-574, 653, 654			
Okanogan	Aug. 18-Nov. 15	GMUs 203, 209-243			
East Cascades	Aug. 1-Nov. 15	GMUs 244-247, 249-251, 328, 329-368, 382, 388, 578			
Northeastern A	Sept.1-Nov. 15	GMUs 101-121, 204			
Northeastern B	Aug. 18-Nov. 15	GMUs 124-130			
Blue Mountains	Sept. 1-Nov. 15	GMUs 145-154, 162-186			
Columbia Basin	Aug. 1-Nov. 15	GMUs 133, 136, 139, 142, 248, 254, 260-290, 371-381			
Long Island	Sept. 1-Nov. 15	GMU 699**			

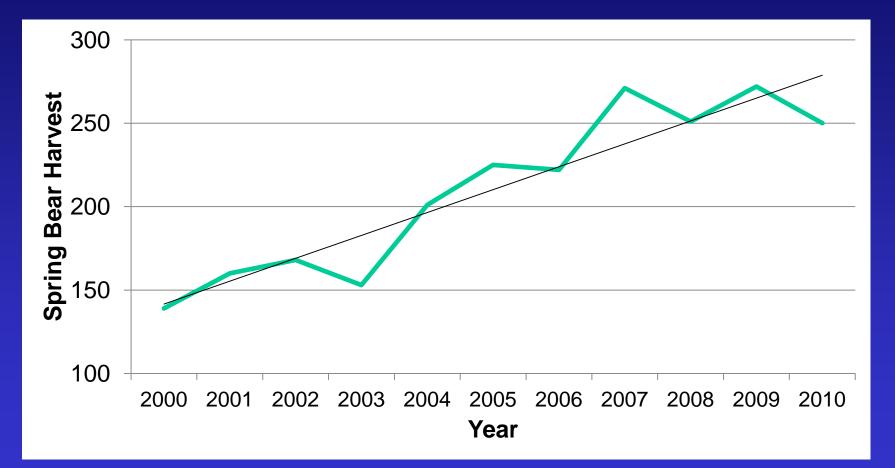
Information is subject to changes and amendments over time

Spring Bear Seasons

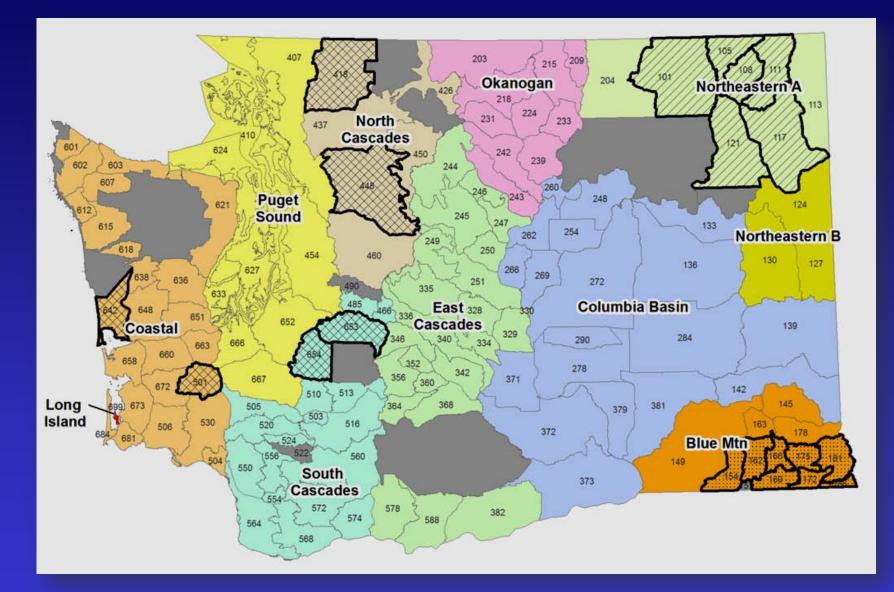
Capitol Forest Spring 2005 Weight: 375 lbs. field dressed Skull Green Score: 19 12/16" Front pad: 5 1/4" across Rear pad: 6.5" long

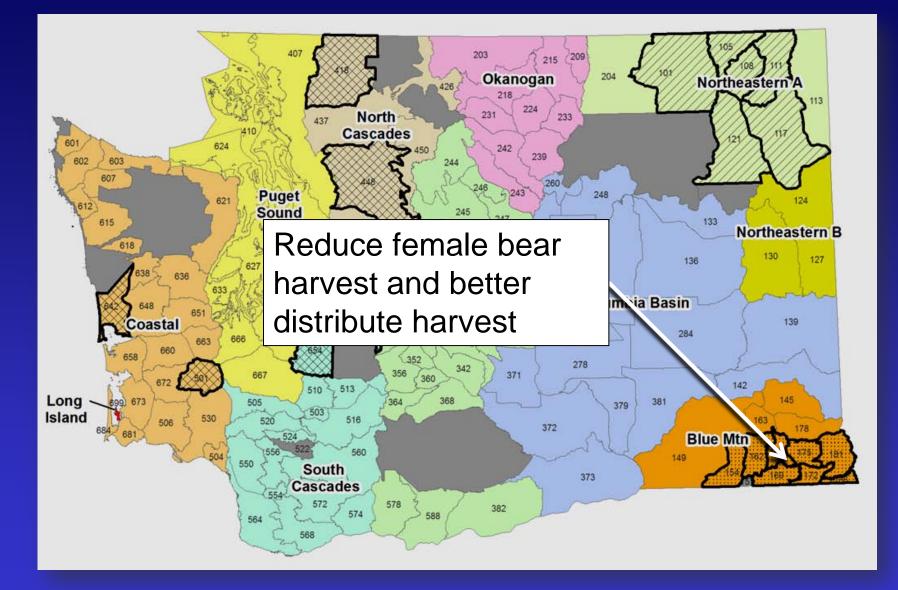
Information is subject to changes and amendments over time

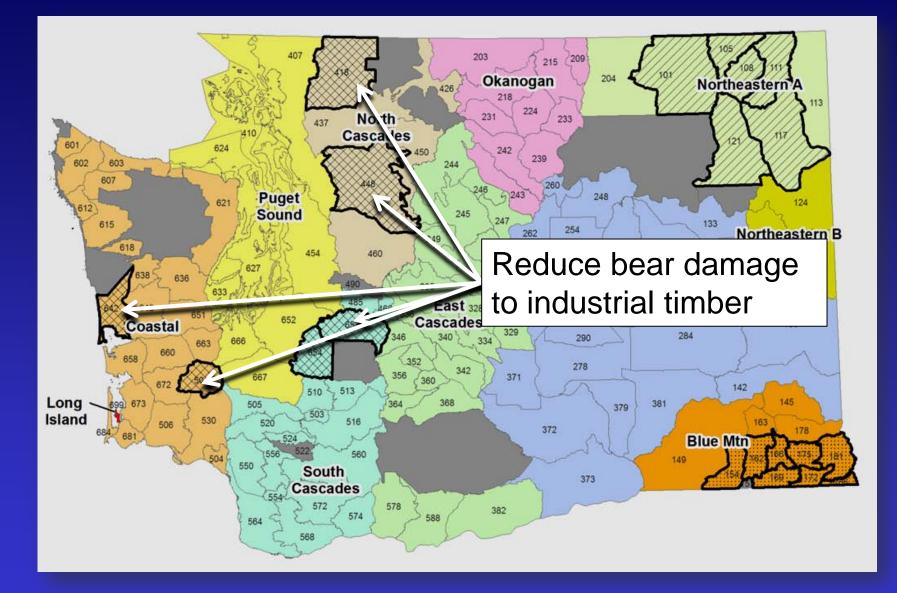
Statewide Spring Bear Harvest Spring Seasons and Tree Depredation Kills

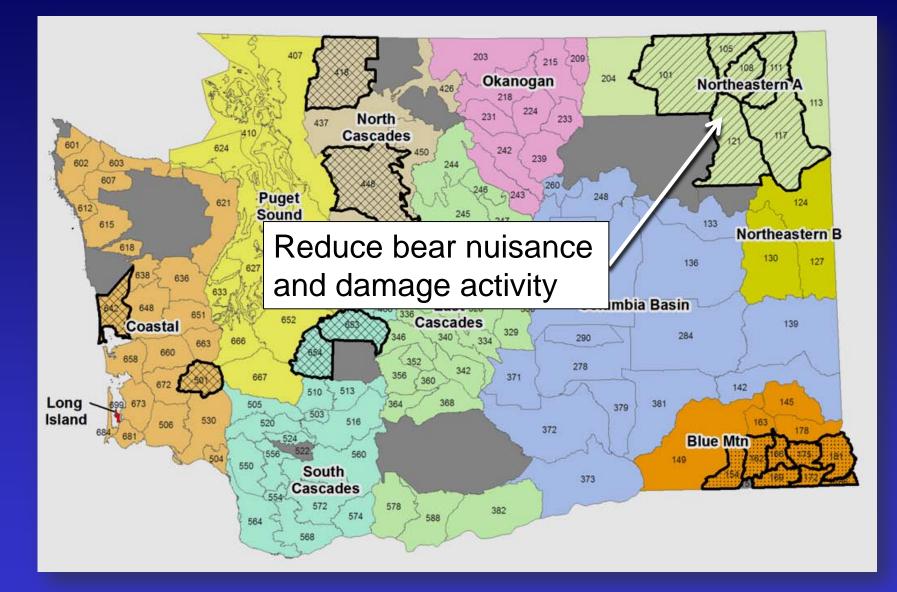


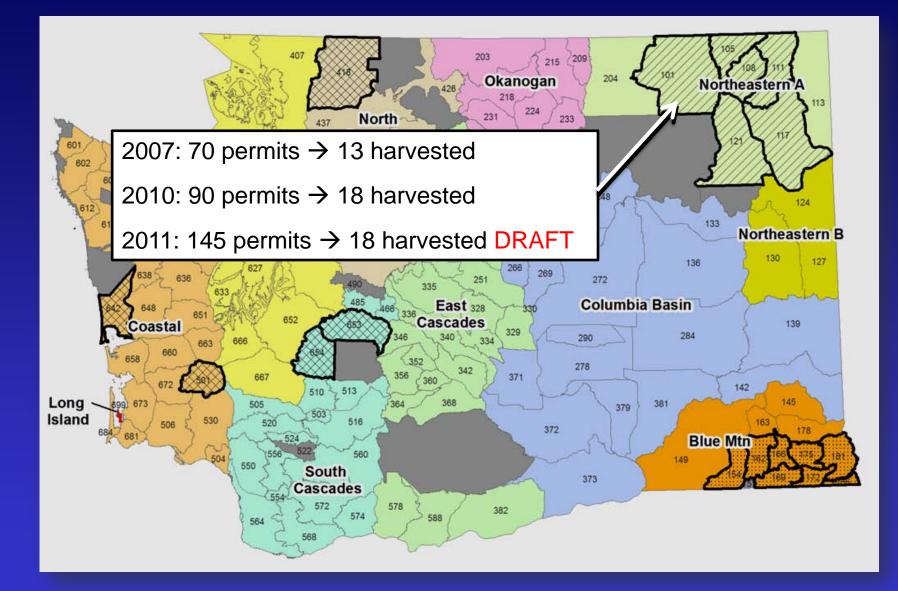
Information is subject to changes and amendments over time











Recommendation

Status quo, except remove the Lincoln hunt area. The participating landowner has opted out of the bear damage hunt.

Hunt Choice	Hunt Name	Hunt Area	2013 Hunt Dates ^b	Permits	2012 Apps/ Avg Pts
7000	Sherman	GMU 101	April 1-June 15	25	
7001	Kelly Hill	GMU 105	April 1-June 15	25	
7002	Douglas	GMU 108	April 1-June 15	20	
7003	Aladdin	GMU 111	April 1-June 15	25	
7004	49 Degrees North	GMU 117	April 1-June 15	25	
7005	Huckleberry	GMU 121	April 1-June 15	25	
7006	Blue Creek	GMU 154	April 15-May 31	15	
7007	Dayton	GMU 162	April 15-May 31	15	
7008	Tucannon	GMU 166	April 15-May 31	5	
7009	Wenaha	GMU 169	April 15-June 15	45	
7010	Mt. View	GMU 172	April 15-May 31	15	
7011	Lick Creek	GMU 175	April 15 - May 31	15	
7012	Couse	GMU 181	April 15-May 31	4	
7013	Grande Ronde	GMU 186	April 15-May 31	5	
7014	North Skagit ^a	That portion of GMU 418 that is designated as the hunt area by DNR, Sierra Pacific, and Grandy Lake Timber company.	April 15-May 31	20	
7015	Monroe ^a	That portion of GMU 448 that is designated as the hunt area by DNR, Green Crow, and Longview Timber Lands.	April 15-May 31	25	
7016	Copalis ^a	That portion of GMU 642 that is designated as the hunt area by Rayonier Timber Company.	April 15-June 15	100	
7017	Kapowsin ^a	That portion of GMUs 653 and/or 654 that is designated as the hunt area by Hancock For- est Management and International Forestry.	April 15-June 15	150	
7018	Lincoln^a	That portion of GMU 501 that is designated - as the hunt area by participating commercial timber landowners.	April 15-June 15	-75	

Information is subject to changes and amendments over time

Questions

Information is subject to changes and amendments over time