

Acquisition Steps

Scoping and Need

Evaluation and Prioritization



Land Transaction

> Integrating Ownership

Acquisition Steps

Scoping and Need

Evaluation and Prioritization



Land Transaction

> Integrating Ownership

Land Transaction Stages

- Appraisal
- Appraisal Review
- Negotiations
- Purchase Option
- Fish and Wildlife Commission Approval *
- Close





Land Transaction **Appraisal**

- Appraisal Required by RCW 8.26.180
 - "(2) Real property shall be appraised before the initiation of negotiations ..."
 - "(3) The acquiring agency shall provide the owner of real property to be acquired with a written statement of ... the amount it established as just compensation."



Land Transaction Appraisal

- Appraisal Standards
 - Determined by funding source
 - State funds require the Uniform Standards of Professional Appraisal Practice, referred to a USPAP
 - Federal funds require Uniform Standards for Federal Land Acquisition, referred to as "yellow book"



Land Transaction Appraisal

- Independent Fee Appraisers
 - 43 firms under contract
 - Firms selected based on knowledge in an area or property type
- Appraisal Review
 - Reviewed for compliance with appraisal standards
 - WDFW Chief Appraiser Shawn Kyes, MAI
 - Federal funds also require federal review
- Just Compensation Established Negotiations Begin

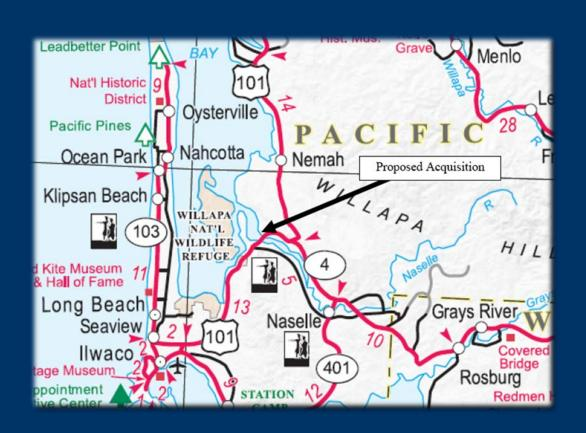


U.S. FISH & WILDLIF SERVICE

















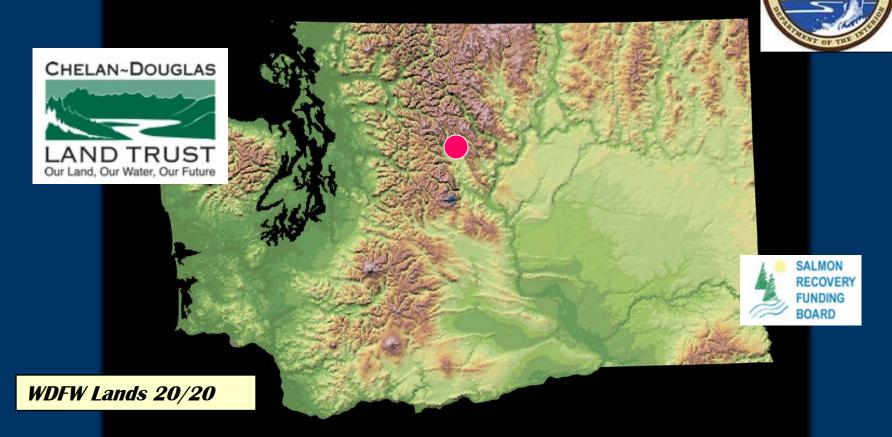







- Strong Local Support
- Donated Funds From Forterra
- North American Wetlands
 Conservation Act
- Migratory Bird Conservation Fund
- \$1,300 Annual Operating Cost





U.S. FISH & WILDLIFF SERVICE



- Upper Columbia Spring Chinook
- Upper Columbia Steelhead
- Bull Trout
- Sockeye




- 1,300 feet frontage on Icicle Creek
- 1.4 miles south of Leavenworth
- Threat of Residential Subdivision



- Upper Columbia Spring Chinook
- Upper Columbia Steelhead
- Bull Trout
- Sockeye

- Walk In Water Access
- Fishing and Floating
- Small Parking Lot on County Road



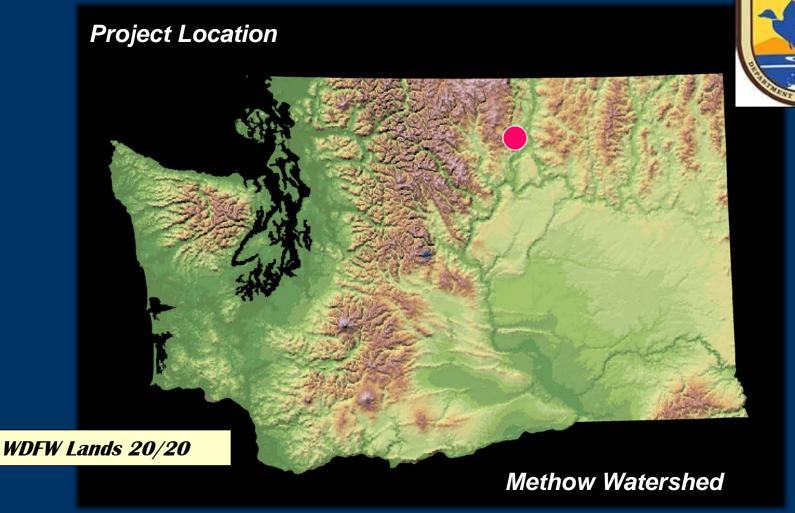


Purchase Funding


- Chelan-Douglas Land Trust \$74,000
- Salmon Recovery Funding Board \$296,000

Operation and Maintenance

- Estimated at \$1,500
- Discover Pass



U.S. FISH & WILDLIF SERVICE



Funding:

Funding Type	SP Code	Grant Program	Total Amount	Federal Share	State Share	Private Share
Grant Program	5955	Title VIII HCP Land Acquisition Grants to States	\$10,000,000.00	\$4,500,000.00	\$5,500,000.00	\$0.00
		Totals:	\$10,000,000.00	\$4,500,000.00	\$5,500,000.00	\$0.00

Objectives and Benefits:

The goal of this Methow Valley, Phase 7 project is to purchase about 3,025 acres of conifer forest, shrub-steppe, riparian, and in-stream habitats, including over a half mile of Libby Creek, in the Methow Watershed from willing sellers. The objectives for this phase of funding are to: 1) acquire and permanently protect heavily utilized denning/foraging habitat critical to the only documented wolf pack in the Washington Cascades; 2) secure loulland movement corridors that link expansive habitats on federal and state lands for rare carnivores (grizzly bear, wolf, lynx); 3) protect critical winter and spring range (limiting factor) for mule deer to ensure their year-round life stage requirements are met; 4) secure key migration routes that link seasonal ranges for mule deer (important bear and wolf prey); 5) protect spawning, rearing, migration, and over-wintering habitat for listed salmonist by securing instream and riparian habitats, and wetlands; 6) protect uplands and riparian zones that provide foraging, roosting, and inesting habitat for bid and golden eagles; 7) protect critical low-elevation forest and shrub-steppe habitats for several state candidate bird, but, reptile and amphiblian species; and 8) continue to build a linked, judge each greated system of protected critical habitats capable of maintaining the watershed's extraordinary biodiversity in an area of

Location:

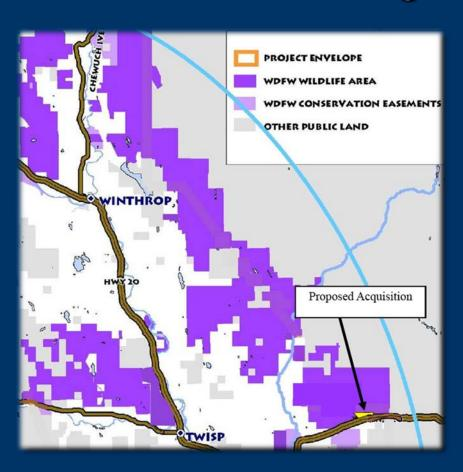
Congressional Districts: (Washington) 05

Federal Aid Information Management System (iFAIMS)

This World Wide Web server is maintained by the U.S. Fish & Wildlife Service, Division of Federal Ald. It is operated in accordance with the Service's Internet Privacy Policies. Please direct questions and comments to, The Division of Federal Aid at faims@tws.gov.

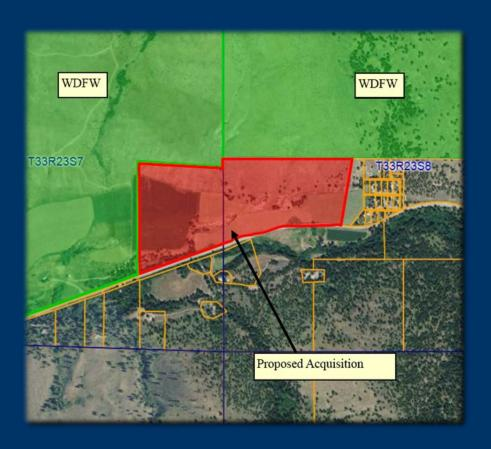
- Shrub Steppe
- Mule Deer Migration
- Riparian Habitats





- Within Project Area
- Inholding in Wildlife Area
- Eliminate Threat of Development





- Purchase funded by USFWS
 Section 6 Program
- Annual Operation Cost
 Estimated at \$650
- Payment in-lieu of tax to
 Okanogan County \$160

