

Acquisition Steps

Scoping and Need

Evaluation and Prioritization

Land Transaction

> Integrating Ownership

Acquisition Steps

Scoping and Need

Evaluation and Prioritization

Land Transaction

> Integrating Ownership

Land Transaction Stages

- Appraisal
- Appraisal Review
- Negotiations
- Purchase Option
- Fish and Wildlife Commission Approval *
- Close

Land Transaction Appraisal

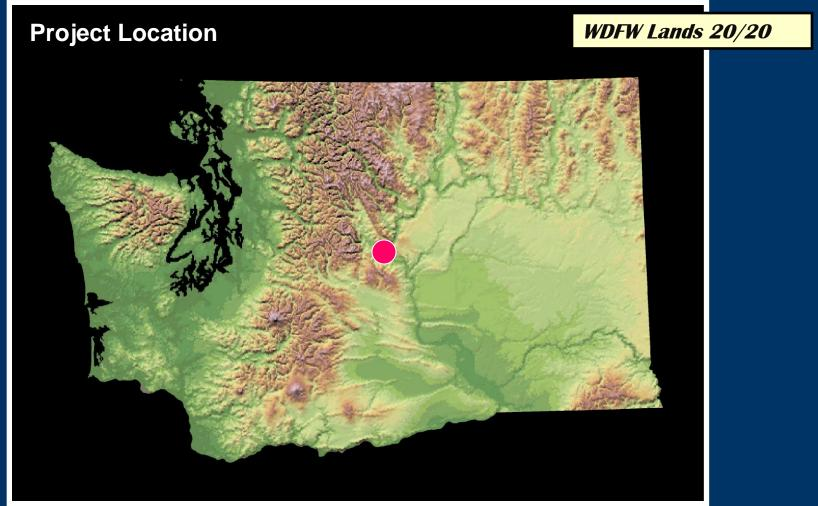
- Appraisal Required by RCW 8.26.180
 - "(2) Real property shall be appraised before the initiation of negotiations ..."
 - "(3) The acquiring agency shall provide the owner of real property to be acquired with a written statement of ... the amount it established as just compensation."


Land Transaction Appraisal

- Appraisal Standards
 - Determined by funding source
 - State funds require the Uniform Standards of Professional Appraisal Practice, referred to a USPAP
 - Federal funds require Uniform Standards for Federal Land Acquisition, referred to as "yellow book"

Land Transaction Appraisal

- Independent Fee Appraisers
- Appraisal Review
 - Reviewed for compliance with appraisal standards
 - WDFW Chief Appraiser Shawn Kyes, MAI
 - Federal funds also require federal review
- Just Compensation Established Negotiations Begin









A. STEMILT PARTNERSHIP MEMBERS

The Stemilt Partnership (Partnership) is composed of more than 20 organizations representing a variety of interests in the Stemilt-Squilchuck watershed. The Partnership was formed in spring 2007 in response to the proposed sale of four sections of public land owned and managed by the Washington Department of Natural Resources (DNR). In July 2007, DNR removed the four sections of land from the land-exchange effort per the request of Chelan County and the Partnership.

Members of the Stemilt Partnership include:

Apple Country Snowmobile Club

Beehive Irrigation District

Chelan County

Chelan County Public Utility District

Chelan-Douglas Land Trust

Citizens and Growers of the Stemilt and Southchuck Bastns

oquicides basins

Highline Ditch Company

Lake Cortez Water Association

Lockwood-Canady Irrigation Company

Lower Stemilt Irrigation District

Malaga-Colockum Community Council

Malaga Water District

Mission Ridge Ski and Snowboard Resort

Rocky Mountain Elk Foundation

Soutlchuck Water Users Association

Stemilt Irrigation District

The Trust for Public Land

Three Lakes Maintenance Corporation

U.S. Forest Service

Washington Department of Fish and

Wildlife

Washington Department of Natural Resources

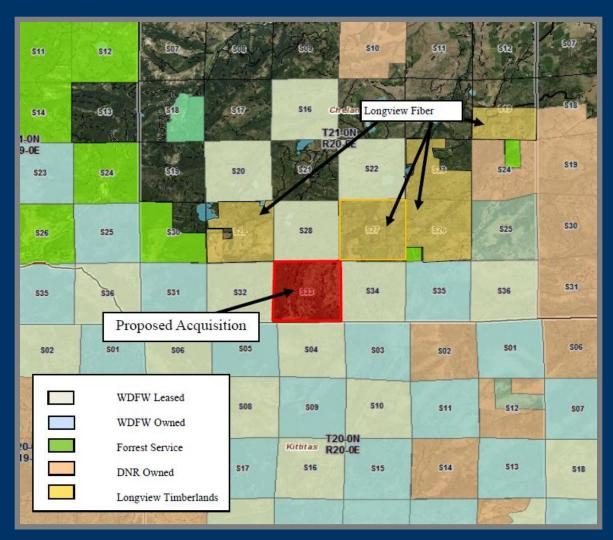
Washington State Parks

Wenatchee Heights Reclamation District


Wenatchee Sportsmen's Association

Wenatchee Valley Fly Fishers

WRIA 40A Watershed Planning Unit



- WDFW to Acquire 640 Acres (marked in red)
- Chelan County to Acquire 3,370 Acres (marked in yellow)














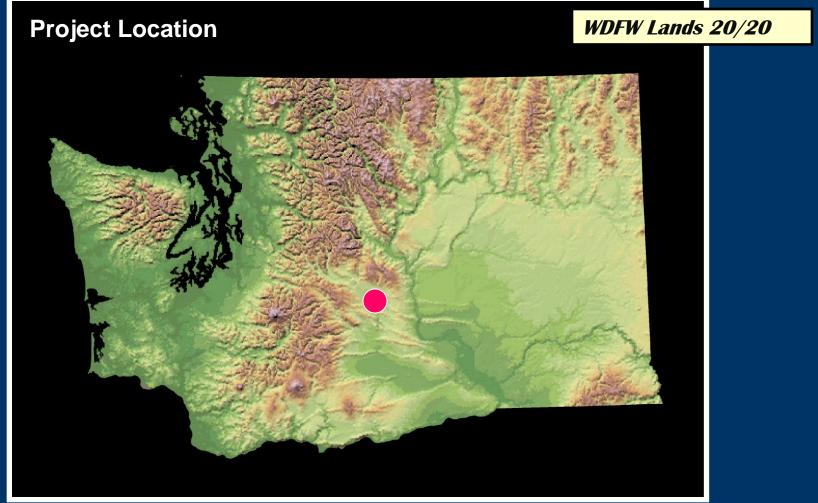
Stemilt Basin Unit,
 Colockum Wildlife Area

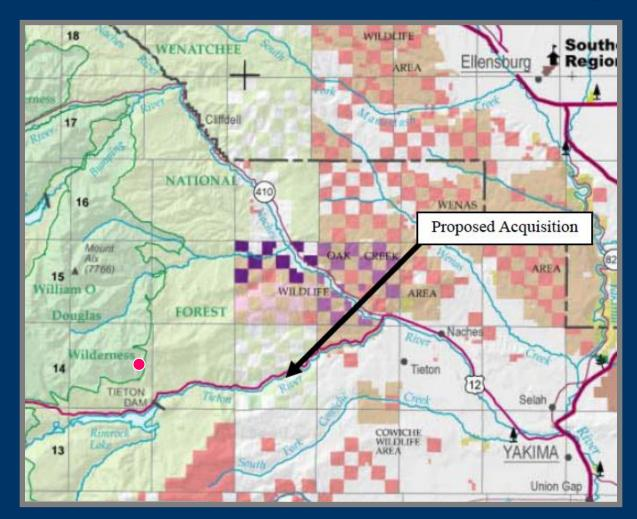
 Annual Operating and PILT Estimated at \$6,500

 640 Acre Purchase Funded by U. S. Fish and Wildlife Service

Chelan County 3,370 Acres
Funded by Washington Wildlife
and Recreation Program and
the US Forest Service





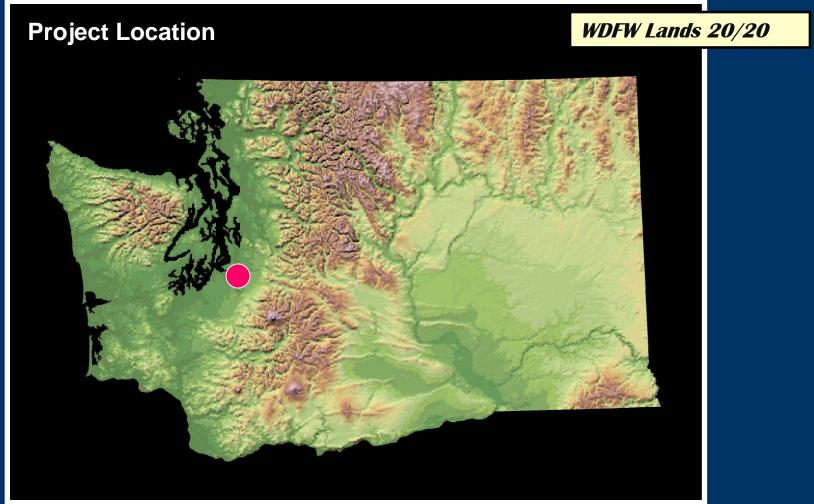







- Oak Creek Wildlife Area
- Annual Operation and Payment In-lieu of Taxes Estimated at \$100

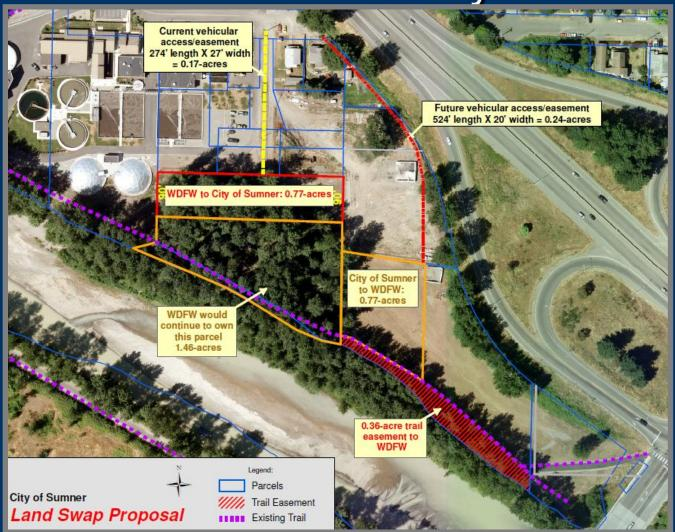
City of Sumner Exchange Pierce County



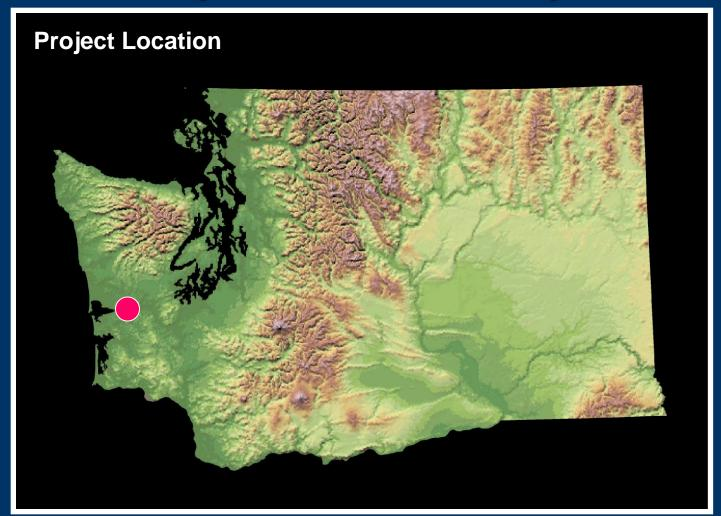
City of Sumner Exchange Pierce County



City of Sumner Exchange Pierce County



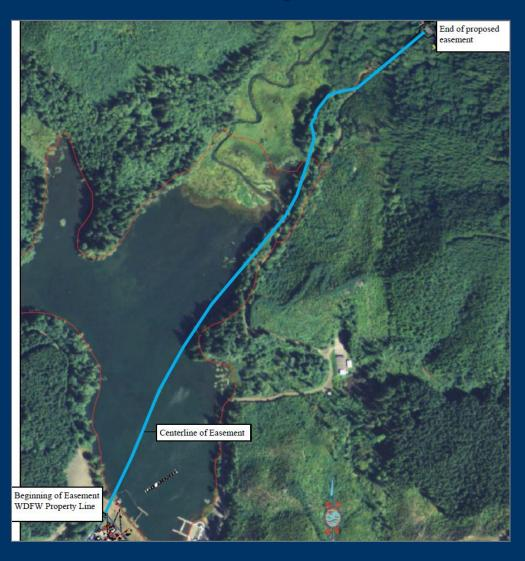
Lake Aberdeen Pipeline Easement Grays Harbor County



Lake Aberdeen Pipeline Easement **Grays Harbor County**



Lake Aberdeen Pipeline Easement Grays Harbor County



- Easement Length Approximately 3,900 Feet
- Provided by the City of Aberdeen at no cost

PUBLIC COMMENT Land Transactions

- April 11 & 12, 2014