## Land Transactions October 27<sup>th</sup> & 28th, 2017

## **Acquisition Steps**



Lands 20/20 and Funding

#### Land Transaction

#### Integrating Ownership

## **Acquisition Steps**

#### Scoping and Need

Lands 20/20 and Funding Land

Integrati

**Transaction** 

### Land Transaction Stages

- Letter of Intent
- Appraisal/Review
- Negotiations
- Purchase Option
- Fish and Wildlife Commission Approval
- Close

### Land Transaction Appraisal

- Appraisal Required by RCW 8.26.180
- Appraisal Standards
- Independent Fee Appraisers
- Appraisal Review

### Land Transaction Stages

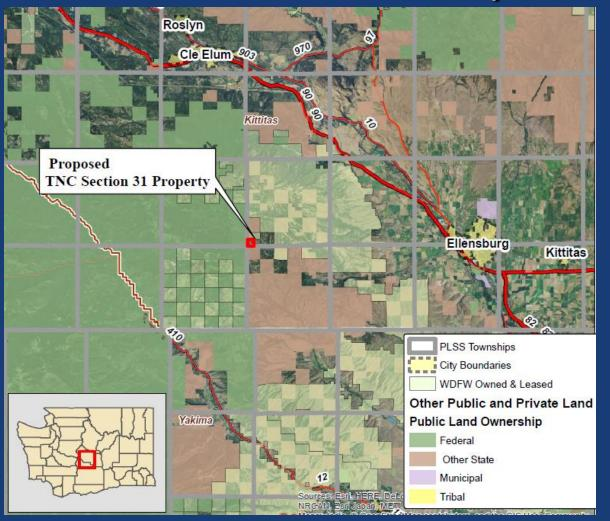
- Letter of Intent
- Appraisal/Review
- Negotiations
- Purchase Option
- Fish and Wildlife Commission Approval
- Close

#### TNC, Section 31 Property Kittitas County



142 +/acres

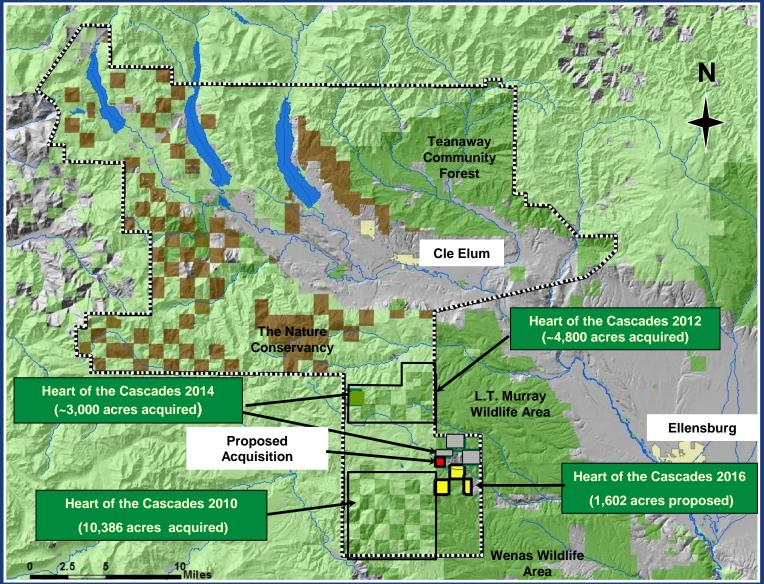
#### TNC, Section 31 Property Kittitas County



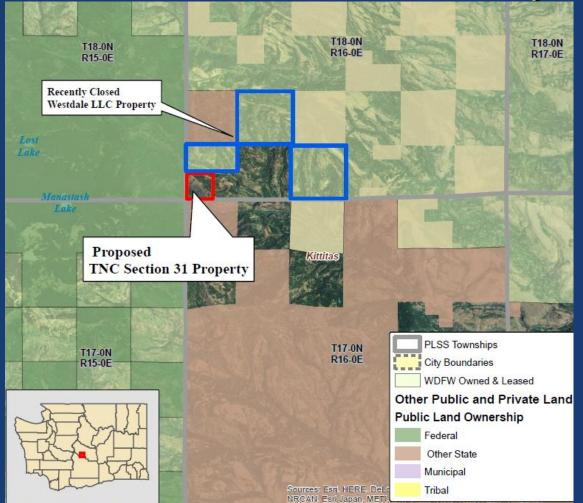
Appraised Value \$142,000



#### TNC, Section 31 Property LT Murray WLA, Kittitas County



#### TNC, Section 31 Property Kittitas County



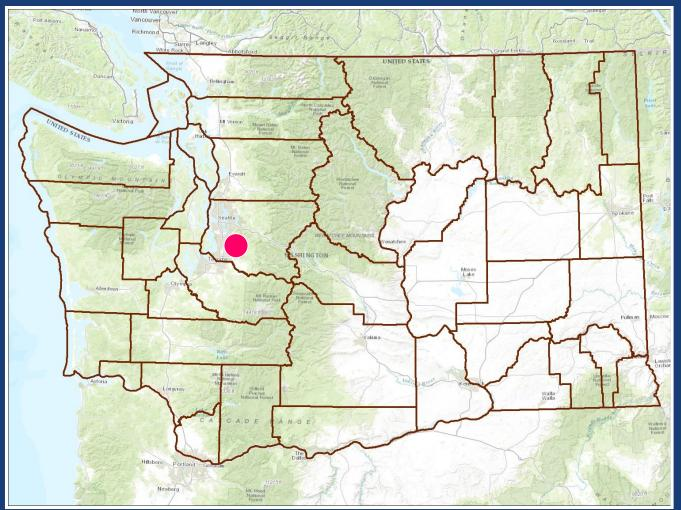


Annual O & M \$1,846 PILT = \$653/year

#### TNC, Section 31 Property Kittitas County

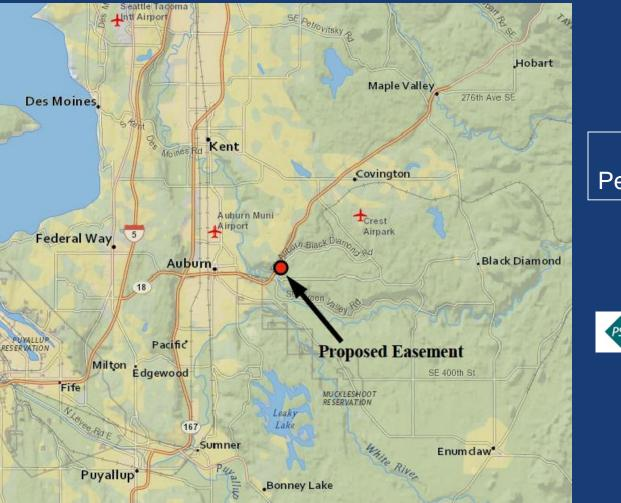


#### Soos Creek Hatchery Easement King County





#### Soos Creek Hatchery Easement King County



15' wide Perpetual Easement



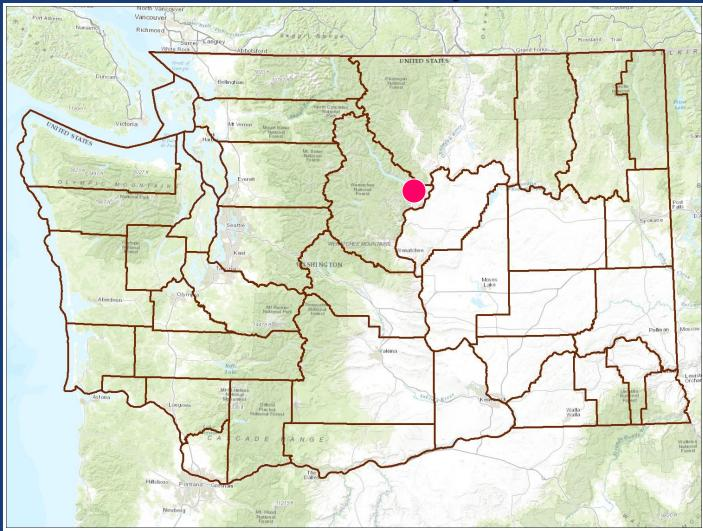
#### Soos Creek Easement King County



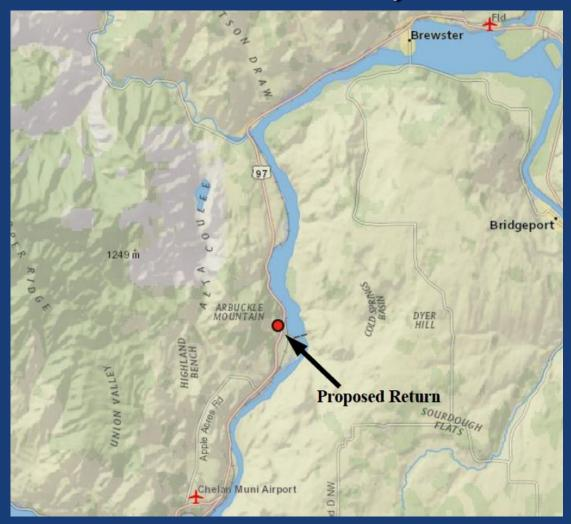
Meeting Presentation

~ 1,500 feet

#### Wells Fish Hatchery Property Chelan County



#### Wells Fish Hatchery Property Chelan County

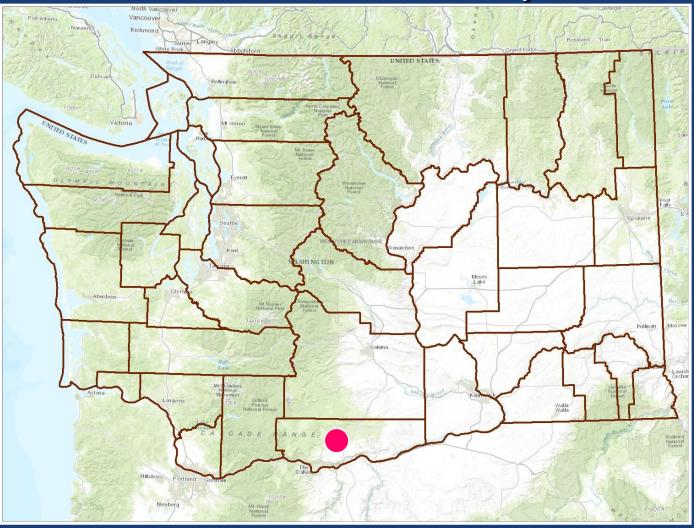


#### Wells Fish Hatchery Property Chelan County

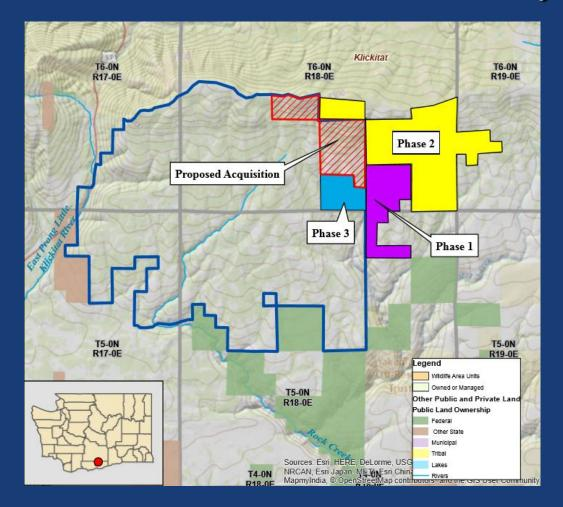


2.2 acres3 residences

October 27 & 28, 2017 WDFW Commission Meeting Presentation

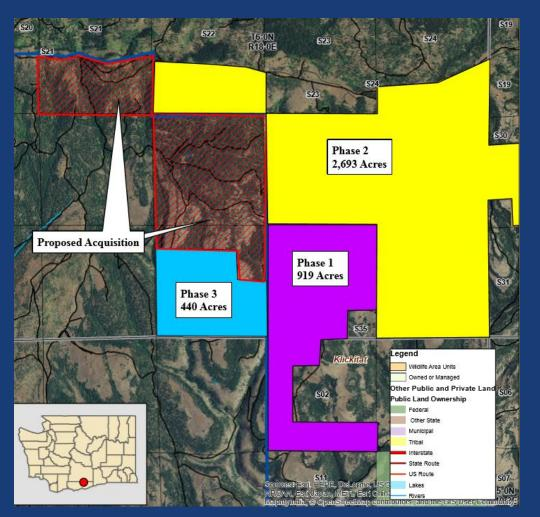


1,154 +/acres



#### Appraised Value \$851,000





Annual O & M ~ \$15,000

PILT = \$8,839/year

#### Working Lands Partnership

#### Eastern Klickitat Conservation District

#### **Central Klickitat Conservation District**



## PUBLIC COMMENT

# Land Transactions October 27<sup>th</sup> & 28th, 2017