General Information

Washington Department of Fish & Wildlife (WDFW)

Joe Stohr, Director

Ron Warren, Assistant Director, Fish Program

Washington Fish & Wildlife Commission

Dr. Bradley Smith, Chair, Bellingham Larry Carpenter, Vice Chair, Mount Vernon Barbara Baker, Olympia Jay Holzmiller, Anatone Robert "Bob" Kehoe, Seattle Jay Kehne, Omak Dr. Don McIsaac, Hockinson Kim Thorburn, Spokane David Graybill, Leavenworth

How to Use This Pamphlet

This pamphlet is effective <u>July 1, 2018 through June 30, 2019</u> and contains information you need to legally fish throughout Washington State (see WAC summary information below).

Read the General Information Pages.

Read the Licensing and Catch Record Card information. Read the Selective Fishing and Fish Handling information (page 5). Also be sure to look at the "Update from WDFW" (page 3).

- 2 Read the Statewide General Rules (page 4).
- Read the Freshwater, Marine Area, or Chellfish/ Seaweed Section.

Read Statewide General Rules pertaining to the section in which you intend to fish.

4 Read the Special Rules for Area and Species You Intend to Fish.

These rule modifications supersede the General Rules and are listed as they apply to specific areas or species.

This pamphlet is a summary of WDFW regulations. Before fishing in a National Park or on an Indian reservation, contact the Park or Tribe to check their regulations (see page 2 for contact information).

5 Check for Emergency Rules.

Emergency rules may occur throughout the year and will supersede the rules contained in this pamphlet. Changes can be found by calling the WDFW Fishing Hotline (360) 902-2500 or Shellfish Rule Change Hotline (866) 880-5431, contacting statewide customer service (360) 902-2700 (8:00 a.m.-5:00 p.m. Mon. - Fri.), or by visiting the WDFW website https://fortress.wa.gov/dfw/erules/efishrules/.

Contents

Contact Information	
Contact information	2
Update From WDFW	3
Statewide General Rules	4
Salmon and Trout Handling Rules	
License Information	
Catch Record Cards	8
Catch Record Card Codes	9
Definitions10-	-11
FRESHWATER GENERAL RULES	
Statewide Freshwater Rules13-	15
RIVERS17-	76
Puget Sound and Coast Rivers -	
Special Rules17-	42
Trout ID Pictures	
Warmwater Species ID Pictures	77
Columbia Basin Rivers -	
Special Rules44	·76
LAKES78-	94
Westside Lakes - Special Rules 78-	84
Additional Westside Lakes Access Areas	85
Eastside Lakes - Special Rules 86-	94
Additional Eastside Lakes Access Areas	94
MARINE AREAS	
Rockfish ID Pictures95 and 1	24
Salmon ID Pictures	96
Atlantic, Chinook, Coho, and Pink ID	07
	91
Wild/Hatchery ID	97
Wild/Hatchery IDStatewide Marine Area Rules	97
Wild/Hatchery ID Statewide Marine Area Rules Marine Area Definitions and Codes	97 98
Statewide Marine Area Rules	97 98 99
Statewide Marine Area Rules Marine Area Definitions and Codes	97 98 99
Statewide Marine Area Rules Marine Area Definitions and Codes Marine Area Rules & Maps100-1	97 98 99 23
Statewide Marine Area Rules	97 98 99 23 25 25
Statewide Marine Area Rules	97 98 99 23 25 25
Statewide Marine Area Rules	97 98 99 23 25 25 27
Statewide Marine Area Rules	97 98 99 23 25 25 27 28 29
Statewide Marine Area Rules	97 98 99 23 25 25 27 28 29 31
Statewide Marine Area Rules	97 98 99 23 25 25 27 28 29 31 33
Statewide Marine Area Rules	97 98 99 23 25 27 28 29 31 33 34
Statewide Marine Area Rules	97 98 99 23 25 27 28 29 31 33 34 35
Statewide Marine Area Rules	97 98 99 23 25 27 28 29 31 33 34 35 ES
Statewide Marine Area Rules	97 98 99 23 25 27 28 29 31 33 34 35 ES

WAC Summary Information

This pamphlet is a summary of fishing regulations (Chapters 220-200, 220-220, 220-300, 220-302, 220-303, 220-305, 220-310, 220-311, 220-313, 220-320, and 220-330 of the Washington Administrative Code, adopted by the Washington Fish and Wildlife Commission; and Title 77 of the Revised Code of Washington, adopted by the Legislature). This pamphlet does not contain nor is it intended to contain all Department regulations.

This program receives Federal financial assistance from the U.S. Fish and Wildlife Service. It is the policy of the Washington Department of Fish and Wildlife (WDFW) to adhere to the following: Title VI of the Civil Rights Act of 1964, Section 504 of the Rehabilitation Act of 1973, Title II of the Americans with Disabilities Act of 1990, the Age Discrimination Act of 1975, and Title IX of the Education Amendments of 1972. The U.S. Department of the Interior and its bureaus prohibit discrimination on the basis of race, color, national origin, age, disability and sex (in educational programs). If you believe that you have been discriminated against in any program, activity, services, or facility, please contact the WDFW ADA Program Manager at P.O. Box 43139, Olympia, Washington 98504, or write to: Chief, Public Civil Rights Division, Department of the Interior, 1849 C Street NW, Washington DC 20240.

Contact Information

Fish Program Statewide Customer Service

1111 Washington St. SE, Olympia, WA 98501-1091 (360) 902-2700 (8:00 a.m.-5:00 p.m. Monday-Friday)

For fishing regulation questions, e-mail: fishregs@dfw.wa.gov

For all other questions or comments, e-mail: fishpgm@dfw.wa.gov

Internet address:https://wdfw.wa.gov

Other WDFW Customer Service

WDFW Licensing: (360) 902-2464 (24 hours)

WDFW Wildlife: (360) 902-2515 WDFW Habitat: (360) 902-2534

WDFW Enforcement: (360) 902-2936

WDFW Regional Offices (8:00 a.m.-5:00 p.m. Monday-Friday)

Region 1 Spokane	(509) 892-1001	2315 N Discovery Pl., Spokane Valley, WA 99216-1566
Region 2 Ephrata	(509) 754-4624	1550 Alder St. NW, Ephrata, WA 98823-9699
Region 3 Yakima	(509) 575-2740	1701 S 24th Ave., Yakima, WA 98902-5720
Region 4 Mill Creek	(425) 775-1311	16018 Mill Creek Blvd., Mill Creek, WA 98012-1541
Region 5 Ridgefield*	(360) 696-6211	5525 S 11th St., Ridgefield, WA 98642
Region 6 Montesano*	(360) 249-4628	48 Devonshire Rd., Montesano, WA 98563-9618

*These offices operate 24-hour local recreational information lines which can be accessed by calling the listed telephone numbers and listening to the instructions.

Hotline Numbers

Fishing Emergency Regulation Hotline: (360) 902-2500 Shellfish Rule Change toll-free Hotline: (866) 880-5431

Department of Health Contact Information

To check on Contaminants in Fish Advisories: (877) 485-7316

To check on Shellfish Advisories (Marine Toxins/PSP): (800) 562-5632 or www.doh.wa.gov/shellfishsafety.htm





WDFW Enforcement

For non-emergency violations/poaching: Call WDFW toll-free 1-877-933-9847 (1-877-WDFW-TIP).

See page 5 for more details

To report commercial derelict fishing gear: Call toll-free (855) 542-3935 To report fish kills, oil or hazardous material spills, contact Department of Emergency Management: (800) 258-5990

Fishing & Shellfishing Rules in State and National Parks, Federal Lands, Indian Reservations and Canada

Contact Olympic National Park at (360) 565-3000 or https://www.nps.gov/olym/index.htm, Gifford Pinchot National Forest at (360) 891-5000 or www.fs.fed.us/qpnf, Mt. Rainier National Park at (360) 569-2211, or North Cascades National Park at (360) 854-7200. For rules and other information that apply within State Parks call (360) 902-8500.

State licenses and rules apply on National Forest lands.

Before fishing on Indian reservations, contact the tribe for the necessary permits and rules. Quinault Indian Nation (360) 276-8211; Colville Confederated Tribes (509) 634-2110; Puyullap Tribe of Indians (253) 845-7747; Puyallup Tribal shellfish permits and rules (253) 573-7909; Yakama Nation (509) 865-5121; Swinomish Indian Tribal Community (360) 466-3163; Makah Tribe (360) 645-2201; Kalispell Tribe (509) 445-1147.

An access permit is required to fish waters on the Joint Base Lewis-McChord Reservation. For fishing Nisqually River on base, call: (253) 967-6277. For fishing waters on McChord field call (253) 982-3913 or (253) 967-7744.

General inquiries about Canadian fishing regulations and licensing, call (604) 666-0384 or fax (604) 666-1847.

Update From WDFW

Message from the Director and Commission Chair

Seasoned anglers will notice several changes to this year's sportfishing rules pamphlet. Based on public feedback, we have attempted to make some of our complex fishing regulations easier to understand. Primarily, anglers should be aware of changes to regulations for freshwater species – such as steelhead, trout, and warmwater fish – in the state's rivers, streams, and lakes.

For example, we've reduced the number of exceptions to the year-round lake season and eliminated mandatory steelhead retention in most places. We have also standardized the daily limit and minimum size requirements for bass, walleye, and channel catfish in the Columbia River (downstream of Chief Joseph dam) and its tributaries. This change aligns regulations for several rivers in most of the region.

Additionally, we've made an effort to clearly describe regulations in each river section. In some cases, that means we've specified rules for many additional smaller sections of a river that are different than the sections anglers are accustomed to.

These improvements are captured not only in this pamphlet but also in our new Fish Washington sportfishing rules mobile app, which is free to download. The app allows anglers to find fishing opportunities nearby, provides details on harvest limits and allowable gear for fishable species in each waterbody, and provides locations of boat launches and other fishing access points.

We hope our efforts to make regulations easier to understand will inspire you to gather up your family and friends and head out to your favorite fishing spot this year. There are plenty of excellent fishing opportunities available throughout the state.

It should be another great year of fishing in Washington.

Good luck!



Joe Stohr, Director, Washington Department of Fish and Wildlife

New for 2018-19

- New Fish Washington app now available (see below)
- WDFW Fishing Derby runs through October 31, 2018 (see page 85)
- Unlisted streams have an open season from Saturday before Memorial Day through October 31 (see page 14)
- Bass, walleye, and channel catfish standardized regulations for the Columbia River including tributaries from Buoy 10 to Chief Joseph Dam
- Eastern brook trout unless otherwise listed, do not have a daily limit, and do not count toward a daily limit for other trout
- Kokanee unless otherwise listed, have a daily limit of 10, and do not count toward a daily limit for other trout
- Steelhead do not count toward a daily limit for trout and are listed separately within the Special Rules. Also, steelhead mandatory retention regulations have been removed in most areas.
- Voluntary Whale Protection Zone has been added to Marine Area 7 (see page 108)
- Coastal Marine Areas anglers may retain up to 2 canary rockfish as part of the daily rockfish limit, and up to 3 flatfish (except halibut) in addition to the bottomfish daily limit



Statewide General Rules*

Harvest and Possession Rules

You May:

- Clean or portion fish or shellfish while in the field with the following exceptions: It is unlawful for an angler to fail to retain proof of compliance with species, size, number, weight, sex, or wild or hatchery origin restriction, if such restrictions apply, until the angler is ashore and has finished fishing for the day. For all rockfish species and for fish with a length restriction, anglers must retain the fish carcass until coming ashore to comply with the above rule. This does not apply if the catch is in the process of being prepared for immediate consumption.
- Use a rodholder.
- Leave your rod in a rodholder while playing or landing a fish if the rod can be easily removed from the holder.
- Use an electric powered reel attached to a pole.
- Use a downrigger if the line releases from the downrigger while playing or landing the fish.

You May Not:

- · Fish in closed waters.
- Retain wild STEELHEAD.
- Retain DOLLY VARDEN/BULL TROUT except where specially authorized in the special rules.
- · Retain GREEN STURGEON.
- Take, fish for, or possess PACIFIC LAMPREY, WESTERN BROOK LAMPREY, or RIVER LAMPREY, or use any species of LAMPREY for bait.
- Harvest in freshwater any fish not classified as a Food Fish or Game Fish except for NORTHERN PIKE.
- Fish for, retain, or possess CANARY rockfish (except in Marine Areas 1-2), YELLOWEYE rockfish, SIXGILL, SEVENGILL, or THRESHER sharks, PYGMY WHITEFISH, MARGINED SCULPIN, or OLYMPIC MUDMINNOW.
- Fish for, retain, or possess EULACHON (Columbia River Smelt) unless specifically open under emergency regulation.
- Fish for, or harvest fish or shellfish in an area with catch in your possession that does not meet the rules of that area. However, you may pass through such an area without stopping to fish. Also, you may catch fish in one area and land them at a port in a different area even if that different area is closed or has different rules, with the exception of landing HALIBUT in a closed area, or landing BOTTOMFISH caught in Oregon (see page 98). Additionally, see Fish and Shellfish caught in Canada (same page).
- Intentionally waste fish or shellfish. This includes mutilating or clipping fins and then returning to the water any live fish (such as DOGFISH).
- Use SALMON, HERRING, or HALIBUT for anything other than human consumption or fishing bait.
- Continue to fish for SALMON after the adult portion of the daily limit has been retained.
- Fish for (unless authorized by Special Rules) or harass fish within 400 feet downstream of a man-made dam, fish ladder, or other obstruction, or in rearing, holding, or passage facilities.
- Harvest any part of another person's daily limit, except for persons who possess a Designated Harvester Companion Card unless otherwise specified.

You May Not:

- Chum (broadcast feed) to attract Game Fish unless authorized by Special Rules.
- Remove eggs from a salmon to use or preserve them for bait without retaining the carcass from which the eggs were removed.
- · Transport live fish without a permit.
- Possess fish or shellfish that do not meet the minimum and maximum size limits, weight limits, or sex restrictions, or that are in excess of the daily or possession limit.
- Possess STURGEON eggs in the field without having retained the intact carcass of the fish from which the eggs were removed.
- Possess DOLLY VARDEN/BULL TROUT in the field in such condition that the species and total length cannot be determined.
- Possess another person's Food Fish, Game Fish, or shellfish unless it is accompanied by a statement showing the name, address, license number, date, county, and area where it was taken, and the signature of the angler who harvested it.
- Hold recreationally-caught fish or shellfish in storage by a custom canner, hotel or restaurant, or a cold storage plant without tags listing the name and address of the owner of the fish or shellfish.
- Trespass on private property (which often includes the bed of a stream) regardless of whether there is an open season.

You are Required to:

- Cooperate with data collection or other sampling of fish, shellfish or SEAWEED upon request of Department of Fish and Wildlife personnel. This includes relinquishing any part of a SALMON, STEELHEAD, or other species of fish containing coded-wire tags.
- Stop at mandatory check stations established by the Department of Fish and Wildlife.
- Show fish, shellfish, and SEAWEED in your possession and required licenses, Catch Record Cards, and gear being used, upon request of a Fish and Wildlife officer.
- Fill out your Catch Record Card immediately upon retaining SALMON, STEELHEAD, HALIBUT, or STURGEON. For Puget Sound DUNGENESS CRAB, fill out immediately when fishing from a boat or dock, or upon returning to shore when wading or diving.
- Return your Catch Record Card when you are done fishing or by the date printed on your card, even if nothing was caught.

Buying and Selling Fish & Shellfish

You may not offer any recreationally-caught fish or Shellfish for sale or barter.

In order to buy, sell, or possess STEELHEAD, sea-run CUTTHROAT, or DOLLY VARDEN/BULL TROUT lawfully taken by a treaty Indian member: the fish must be accompanied by a written statement showing taker's name, address, tribal affiliation, and treaty fish identification card number, number of fish, date, and location where taken. This rule does not apply to treaty members nor to Game Fish purchased from a fish buyer licensed by the Department of Fish and Wildlife.

Gear Rules

You May Not:

- · Snag or attempt to snag fish.
- Use a net, except a dip net to land legallyhooked fish, a forage fish dip net, or in Marine Areas 1-4, a forage fish cast net for SARDINE and ANCHOVY only.
- Use drugs, explosives, or poison that may kill or injure fish and wildlife.
- Use any type of chemical irritant to harvest fish, or shellfish unless a special exception has been made by the Director.
- Fish with a rod not under your immediate control, or leave your gear unattended.
- Fish for Game Fish, SALMON, STURGEON, SHAD, OCTOPUS, CRAB, or other shellfish with bow and arrow, spear, or spearfishing gear unless authorized by Special Rules.
- Use a gaff hook, except to land LINGCOD (in Marine Areas 1-3 and 4 West of Bonilla-Tatoosh line), HALIBUT, TUNA, or DOGFISH shark that will be retained.
- · Use a HERRING rake or a SMELT rake.
- · Use a crossbow to harvest fish or shellfish.

Fishing in Canadian Waters

In determining the location of the U.S./Canada border, U.S. (not Canadian) navigation charts apply to anglers fishing from vessels registered in the State of Washington.

Fish and Shellfish Caught in Canada

It is lawful to possess Canadian-origin fish or shellfish if you have a Canadian license and salmon conservation stamp (for SALMON), except it is unlawful to possess Canadian-origin YELLOWEYE or CANARY rockfish.

There are special rules for Canadian HALIBUT and SALMON. If you only fish in Canada, contact the Department of Fisheries and Oceans (DFO) or visit their website at www.dfo-mpo.gc.ca for updated Canadian regulations. If you fish for HALIBUT in Washington, the daily limit is one HALIBUT, and the possession limit is two HALIBUT, regardless of where they are taken. No more than one daily limit of HALIBUT may be possessed aboard the fishing vessel.

You may **not** land both a Canadian and a Washington limit of SALMON on the same day (one or the other, but not both).

this unlawful to possess in marine waters, or deliver into Washington, any fresh SALMON taken for personal use from Canadian waters, unless such SALMON meet current regulations for the waters of the applicable Washington Catch Record Card area. However, anglers aboard a vessel may deliver Canadian-origin SALMON into Washington that are lawfully taken in Canada, regardless of whether the SALMON meet the current regulations for the area where delivered, provided anglers meet trip notification requirements. See https://wdfw.wa.gov/licensing/canadian_catch.php.

Anglers are subject to WDFW Enforcement and dockside sampling inspection when landing Canadian catch in Washington waters.

Salmon and Trout Handling Rules

FRESHWATER: "It is unlawful to totally remove salmon, steelhead, or Dolly Varden/Bull Trout from the water if it is unlawful to retain those fish, or if the angler subsequently releases the salmon, steelhead, Dolly Varden/Bull Trout." EXCEPTIONS:

- The Columbia River between the Buoy 10 line and the Rocky Point/Tongue Point line
- The Columbia River from the Rocky Point/Tongue Point line upstream to Hwy. 730 OR/WA border the rules apply only when fishing from vessels less than 30 feet in length during Feb. 15-June 15.

MARINE AREAS 5 through 13: "It is unlawful to bring wild salmon or a species of salmon <u>aboard</u> a vessel if it is unlawful to retain that salmon" ("aboard" means inside the gunwale of a vessel).

MARINE AREA 2-2: "It is unlawful to totally remove salmon from the water if it is illegal to retain those fish, except anglers fishing from boats 30 feet or longer as listed on either their state or Coast Guard registration, are exempt."

How to Release Fish

When you need to release a fish, there are some special precautions you can take to give it the best chance of surviving:

- Minimize handling by leaving the fish in the water.
- Do not net your fish but if you must, use a soft, knotless net or rubber mesh net. Knotless nets are now required in fly-fishing only areas and freshwater areas with selective gear rules.
- Use a hook remover (dehooker) when hooks are imbedded in the mouth or jaw.
- · If a fish has swallowed the hook, cut the leader.
- · Keep fingers away from the eyes and gills of the fish.

Selective Fishing

Selective fisheries for hatchery-produced fish and catch-and-release fisheries are increasingly important to providing recreational fishing opportunities in Washington. To ensure these fisheries are successful, it is absolutely essential that participating anglers comply with all regulations and take great care in releasing unmarked fish to ensure the greatest chance for survival.




Photo shows the proper technique of releasing a fish with a dehooker without bringing the fish aboard the vessel.

Reporting Violations/Poaching

DIAL 911 TO REPORT A LIFE THREATENING EMERGENCY

FOR NON-EMERGENCY VIOLATIONS/POACHING:

- Call WDFW toll-free 1-877-933-9847 (1-877-WDFW-TIP); or
- Use the dedicated WDFW email address (REPORTPOACHING@DFW.WA.GOV); or
- TEXT YOUR POACHING/VIOLATION TIP anonymously to the WDFW poaching hotline 847411 (TIP411).
- 1) Start a text message on your phone. On the first line of the message type the key word WDFWTIP. Then add a space and type in the violation information.
- 2) Then, from the phone's menu, select SEND TO: and type in 847411 (TIP411), and press send (Note: The text message is sent to a special computer server that will mask your identity and assign an alias); OR
- Report the crime on-line to WDFW by using the following web address: https://wdfw.wa.gov/poaching/ or
- Report the crime to the nearest WDFW Regional Office if during normal work hours, 8:00AM-5:00PM, Monday-Friday. Phone numbers are listed in the regulation pamphlet; or
- To report fish and wildlife related crimes and incidents, call WILDCOMM at (360) 902-2936, Option 2 or 3, OR 1 (877) 933-9847
- For further information see https://wdfw.wa.gov/poaching/

FOR OTHER FISH AND WILDLIFE ENFORCEMENT QUESTIONS:

Report lost or stolen recreational shellfish gear online at https://wdfw.wa.gov/enforcement/lost_gear/ FOR AQUATIC INVASIVE SPECIES REPORTS: Call toll-free 1-888-933-9247 (1-888-WDFW-AIS)

Reward Program

Information that contributes substantially to an arrest of another person for violation of Title 77.15 RCW, WAC 220, or WAC 232, including loss of fish, wildlife, or damage to WDFW property, could be eligible for a cash reward. Annually, about \$8,000.00 is paid in rewards.



License Information

License Types

LICENSES VALID FROM APRIL 1 - MARCH 31

Combination License:

Allows you to fish in freshwater and saltwater, and harvest shellfish (including razor clams) and seaweed (optional catch record card included; catch record card requirements on page 8).*

Freshwater License:

Allows you to fish in freshwater areas only (optional catch record card included; catch record card requirements on page 8).*

Saltwater License:

Allows you to fish in saltwater areas only (optional catch record card included; catch record card requirements on page 8).*

Shellfish/Seaweed License:

Allows you to harvest razor clams, red rock crab, coastal Dungeness crab, goose barnacles, mussels, octopus, oysters, scallops, sea cucumbers, sea urchins, shrimp, softshell and hardshell clams, squid, and seaweed. No catch record card is required.

1-3 Day Combination Licenses:

These short-term licenses work just like a Combination License and require the purchase of other endorsements where applicable. They are NOT valid for Game Fish (see: page 15) for the 8-day period beginning the fourth Saturday in April, unless you are an active duty resident military personnel. These licenses must be used on consecutive days.

Razor Clam License:

This license (available as an annual or 3-day temporary license) allows you to harvest razor clams. You do not need this license if you already have a Shellfish/Seaweed or Combination license. No catch record card is required.

Puget Sound Dungeness Crab Endorsement:

This endorsement can be added to a Combination or Shellfish/Seaweed license for a fee of \$8.75 and allows you to harvest Puget Sound Dungeness crab (a \$3.80 fee will allow you to add this endorsement to a 1-3 Day Combination License). Separate catch record cards are required and come free with the endorsement (see: catch record card requirements on page 8). There is no fee for juveniles age 14 and under, but the endorsement and catch record card are still required.

Columbia River Salmon and Steelhead Endorsement:

All anglers age 15 and older fishing for salmon or steelhead on the Columbia River or its tributaries must have this endorsement. Check stream listings in special rules identified with Col. R. Salmon/Steelhead Endorsement or see https://wdfw.wa.gov/licensing/crss_endorsement for map. Not required on Free Fishing Weekend.

There are three areas where anglers may legally fish with either a freshwater, saltwater, or combination license. These are Grays Harbor (Marine Area 2-2), Willapa Bay (Marine Area 2-1), and the Columbia River between a line from Rocky Point on the Washington shore to Tongue Point on the Oregon shore and the Buoy 10 line.

Two-Pole Endorsement:

This endorsement allows you to use two fishing poles on most freshwater lakes, ponds, a few sections of certain rivers, and a few marine areas. You must have a fishing license in addition to the endorsement. There are about 90 lakes where you can NOT use two poles. Look for this icon next to the lake listings. You can NOT use two poles in most rivers and marine areas. See individual stream and marine area listings for information where you can use two poles. Not required on Free Fishing Weekend.

Fish Washington License:

Annual combination license which includes: Freshwater, Saltwater, and Shellfish licenses, plus the 3 endorsements Columbia River Salmon and Steelhead, Two-Pole, and Puget Sound Crab.

How to Buy Your License

Dealer Outlets

Get your license TODAY at any of our 600 licensed

dealers Find a nearby dealer at:

https://wdfw.wa.gov/licensing/vendors/

<u>Online</u>

Visit: https://fishhunt.dfw.wa.gov

<u>Telephone</u>

Toll-free: (866) 246-9453 Available 24 Hours a Day

(Note: If you buy online or over the phone, it may take 7-10 business days to receive your license in the mail)

Frequently Asked Questions

Who needs a fishing license?

Everyone age 15 and older. You do not need a license if you are fishing for common carp, crawfish, bullfrogs, or smelt, or to collect relic shells.

Why do you need my social security number?

Federal and state law require everyone 15 and older to provide their social security number before getting any license.

What's a catch record card and do I need one?

You use a catch record card (CRC) to track how many salmon, steelhead, sturgeon, halibut, or Puget Sound Dungeness crab you have harvested. You must have the CRC on your person while fishing (including youth).

License Fees (prices are subject to change)

Annual Fishing Licenses	g Licenses Resident Non- Senior 16+ Resident Resident 70+		Age 15	Resident Disabled***	Non-Resident Disabled Veteran***	
Fish Washington (includes a VAP**)	-	n/a	n/a	n/a	n/a	n/a
Combination (includes a VAP**)	\$55.35	\$124.65	\$19.05	\$8.05	\$11.35	\$55.35
Freshwater (includes a VAP**)	\$29.50	\$84.50	\$7.50	n/a	n/a	n/a
Saltwater (includes a VAP**)	\$30.05	\$59.75	\$8.05	n/a	n/a	n/a
Shellfish/Seaweed	\$17.40	\$36.10	\$7.50	n/a	n/a	\$36.10
Razor Clam	\$14.10	\$21.80	\$13.00	n/a	n/a	\$21.80
Temporary Fishing Licenses	Resident 16+	Non- Resident	Senior Resident 70+	Age 15	Resident Disabled***	Non-Resident Disabled Veteran***
1 Day Combination	\$11.35	\$20.15	\$11.35	n/a	n/a	\$20.15
2 Day Combination	\$15.75	\$28.95	\$15.75	n/a	n/a	\$28.95
3 Day Combination	\$19.05	\$35.55	\$19.05	n/a	n/a	\$35.55
3 Day Razor Clam	\$9.70	\$9.70	\$9.70	\$9.70	\$9.70	\$9.70
Other Items	Resident 16+	Non- Resident	Senior Resident 70+	Age 15	Resident Disabled***	Non-Resident Disabled Veteran***
Columbia River Salmon/Steelhead Endorsement	\$8.75	\$8.75	\$7.10	\$7.10	\$8.75	\$8.75
Two-Pole Endorsement	\$14.80	\$14.80	\$6.00	\$14.80	\$14.80	\$14.80
Puget Sound Crab Endorsement to use with an annual license	\$8.75	\$8.75	\$8.75	\$8.75	\$8.75	\$8.75
Puget Sound Crab Endorsement to use with a temporary license	\$3.80	\$3.80	\$3.80	n/a	n/a	\$3.80
Catch Record Card	Free*	Free*	Free*	Free*	Free*	Free*
Halibut Catch Record Card****	\$5.50	\$5.50	\$5.50	\$5.50	\$5.50	\$5.50
Discover Pass	\$35.00	\$35.00	\$35.00	\$35.00	\$35.00	\$35.00
One-Day Discover Pass	\$11.50	\$11.50	\$11.50	\$11.50	\$11.50	\$11.50

Duplicate licenses are \$9.70 (duplicates are required for lost, stolen or mutilated licenses).

*Your first Catch Record Card is free. Additional and replacements are \$12.60.

**Refer to page 7 Vehicle Access Pass.

***Refer to page 7 criteria for reduced fees.

*****Halibut Catch Record Cards issued with a temporary license (1, 2, or 3 Day Combination) are \$0.00.

Prices shown include all applicable fees. Purchasing multiple items in the same transaction may result in a reduced cost.

License Information

Contact WDFW Licensing

24-hour Customer Service AvailableCall: (360) 902-2464

E-mail: licensing@dfw.wa.gov Visit us on the web at https://fishhunt.dfw.wa.gov or write:

WDFW Licensing Division PO Box 43154

Olympia, WA 98504

Residency (WAC 220-220-050)

To qualify as a Washington resident you must meet certain criteria:

- Maintained a permanent place of abode within the state for at least 90 days preceding license purchase;
- · Washington driver's license:
- · Washington identification card; or
- Military ID with a copy of orders showing Washington as your duty station.

If you do not have the above, you may need to contact WDFW Licensing to provide other documentation (See definition of "Resident" on page 11 for more information).

Free Fishing Weekend June 8-9, 2019

June 8-9, 2019 is "Free Fishing Weekend" in Washington. On these days, fishing licenses are not required. Catch Record Cards are required to fish for salmon, sturgeon, steelhead, Puget Sound Dungeness crab, and halibut (if open). Free fishing days are valid for everyone. All other rules still apply, including seasons, area and lure or bait restrictions, and size and catch limits. A Vehicle Access Pass, Columbia River Salmon/Steelhead Endorsement, and Two-Pole Endorsement are not required during this weekend. Residents and non-residents may participate in Free Fishing Weekend

Each year, the Free Fishing Weekend will be the first weekend in June, <u>after</u> the first Monday in June.

One Day Charter Stamps and Temporary Catch Record Cards

Licensed charters and guides offer fishing services for a fee and can issue a one-day temporary combination fishing license and catch record card.

Reduced Fees Persons with Disabilities

You may qualify for reduced fees if you are a:

- · Veteran with a service-connected disability of 30% or more
- Veteran 65 years of age or older with a serviceconnected disability
- · Resident who permanently uses a wheelchair
- Resident who is blind or visually impaired
- · Resident with a developmental disability

You will need Fisher Disability Status in order to qualify for a Designated Harvester Companion Card which enables you to partake in special fishery programs and allows another licensed person to assist you with fishing activities. Applications must be processed through a Department of Fish and Wildlife office.

To request an application or for more information, contact: WDFW Licensing Division, P.O. Box 43154, Olympia, WA 98504-1091; call (360) 902-2464; or visit us on the web at: https://wdfw.wa.gov/accessibility/.

Reduced Fees for Non-resident Disabled Vets: Non-resident disabled vets meeting eligibility criteria can obtain a Combination Fishing License and hunting licenses at the resident fee for these licenses.

Fishing Contests

Adult - An adult fishing contest exists when six or more licensed anglers (15 years old and above) fish competitively for Game Fish (i.e., trout, bass, walleye, etc.) and determine winners, regardless of the prize value. A permit is required.

Juvenile - A juvenile fishing event is restricted to anglers 14 years old and under. A juvenile fishing event exists when 10 or more juveniles fish competitively for Game Fish (i.e., trout, bass, walleye, etc.) and determine winners, regardless of the prize value. Approval to conduct a juvenile fishing event must be obtained from the WDFW regional office in the region in which the event will occur.

Adult fishing contests or juvenile fishing events that target food fish (i.e., salmon, sturgeon, halibut) do not need a permit and do not need to notify the agency. However, fishing contest organizers should notify the agency so that data can be collected to help better manage the fisheries.

For more information, or to request an application for a permit to conduct a fishing contest, contact the WDFW Fish Program at (360) 902-2700 or visit us on the web at https://wdfw.wa.gov/licensing/fishing_contests. The cost of the permit is \$94 (\$70 non-refundable application fee plus \$24 permit fee).

Parking at State Recreation Lands and Water Access Sites

Anglers, hunters, and others who park on Washington state recreation lands must use either the WDFW Vehicle Access Pass or the Washington State Discover Pass.



Most annual hunting, fishing, and trapping licenses include a complimentary Vehicle Access Pass, which allows you to park at WDFW wildlife areas, boat launches and other water access sites. This pass is good only at WDFW properties.

Washington State Discover Pass

To park at recreational properties owned or managed by Washington State Parks or the Washington Department of Natural Resources, you will need a state Discover Pass. The Discover Pass is also good at WDFW lands and water access sites.

Proceeds from Discover Pass sales support the operation and maintenance of state-managed recreation lands throughout Washington.

More information is online at http://discoverpass.wa.gov/.

Where to purchase

Fishing and hunting licenses, which include the Vehicle Access Pass, and the Discover Pass are available online at https://fishhunt.dfw.wa.gov/#/login; by phone at 360-902-2464; or at retail license vendors throughout the state. A complete vendor list is online at https://wdfw.wa.gov/licensing/vendors/.

The Discover Pass may also be purchased online at http://discoverpass.wa.gov/; by phone at 866-320-9933; and at state parks and parks system offices. Information about sales locations is online at https://discoverpass.wa.gov/133/Where-to-Buy.

You Must Display Your Parking Pass

Whenever you park at state recreation lands, you must display the Vehicle Access Pass or the Discover Pass so that it is visible from outside the vehicle. Both passes may be transferred between two vehicles, but a single pass may be used for only one vehicle at a time.

Youth Fishing

WDFW strongly supports and promotes youth fishing. Everyone 15 years of age and older must have a license. Children 14 years of age and under do not require a license though are still required to hold a valid catch record card where applicable. They must actively participate and be able to demonstrate the ability to handle the gear by themselves. They must follow all the rules and restrictions for that particular species and/or body of water, and are allowed the same daily limit as an adult. Adults may assist and are not required to have a license if they will not be fishing/harvesting themselves, but children must be present and take part in the entire process.





Catch Record Cards

The Catch Record Card is an important management tool for estimating the recreational catch of sturgeon, steelhead, salmon, halibut, and Puget Sound Dungeness crab. A catch record card must be in your possession to fish for these species. Washington Administrative Code (WAC 220-56-175, WAC 220-69-236) requires all kept sturgeon, steelhead, salmon, halibut, and Puget Sound Dungeness Crab to be recorded on your Catch Record Card, and requires all anglers to return their fish Catch Record Card by April 30, or for Dungeness crab by the date indicated on the card, even if nothing is caught or you did not fish. Please use the instruction sheet issued with your card. Please return Catch Record Cards to: WDFW CRC UNIT, PO BOX 43142, Olympia WA 98504-3142. Use examples below to help complete your card correctly. DO NOT RECORD RELEASED CATCH. For Catch Record Card Information call (360) 902-2707.

FOR CATCH AREA CODES. REFER TO THE NEXT PAGE OR THE INSTRUCTION SHEET RECEIVED WITH YOUR CATCH RECORD CARD, OR REFER TO THE WESTSIDE AND EASTSIDE RIVERS SPECIAL RULES SECTIONS WITHIN THIS PAMPHLET

IMMEDIATELY AFTER RETAINING THE SPECIES BELOW AND BEFORE FISHING AGAIN, RECORD CATCH INFORMATION IN <u>INK</u>.

Did you fish for Sturgeon? X Yes ____No

Do Not Record Released Sturgeon

A 50" white sturgeon kept from Snake River below Ice Harbor Dam on March 15 with a vent behind pelvic fins, would be entered as:

640	3	15	W	50
CATCH AREA	MO	DAY	SPECIES	FORK
CODE	(1-12)	(1-31)	CODE	LENGTH

Species Codes:

W = White Sturgeon (barbels near snout tip, vent behind pelvic fins) **GREEN STURGEON MAY NOT BE RETAINED**

Green Sturgeon (barbels near mouth, vent between pelvic fins)



Location of vent



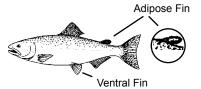
Immediately after retaining a white sturgeon and before fishing again, record catch information in ink. The annual limit is 2 fish, even if an angler possesses both a Washington and an Oregon license and catch record card. After an annual limit has been retained, catch-and-release fishing is allowed only in waters of the Columbia River forming the Oregon/Washington boundary.

Did you fish for Steelhead? X Yes ____No

Do Not Record Released Steelhead

CODE	(1-12)	(1-31)
CATCH AREA	MO	DAY

A hatchery steelhead kept from the Skagit River on Dec. 2 would be entered as above Release wild steelhead.



Hatchery Fish (adipose or ventral fin clipped and a healed scar at the location of the clipped fin)

Wild Fish (adipose and ventral fins intact)

Immediately after retaining a steelhead and before fishing again, record catch information in ink. Additional Catch Cards are available for hatchery steelhead only.

Did you fish for Halibut? X Yes ____No

Do Not Record Released Halibut

A halibut kept from Area 5 on May 26 caught from a private boat would be entered as:

	Released Hallbut							
	CATCH AREA CODE	MO (1-12)	DAY (1-31)	CHAR' PRIVA				
- 1	1		- 0.1		$\overline{}$			
	5	5	26	С	(P)			

All halibut kept are required to be recorded on your catch record card in ALL MARINE AREAS. Immediately after retaining a halibut and before fishing again, record catch information in ink.

Did you fish for Salmon? X Yes ____No

Do Not Record Released Salmon

A 19" Chinook salmon kept from the Cowlitz River below Mayfield Dam on Sept. 15 with clipped adipose fin would be entered as:

				Check C	ne Box F	Per Line	For Spe	ecies Ke	pt	
CATCH AREA CODE	MO (1-12)	DAY (1-31)	CHIN	соно	CHUM	PINK	SOCK	CHIN JACK	COHO	CLIP TYPE
561	9	15								(H) W

- = Hatchery (adipose fin clipped and a healed scar at the location of the clipped fin)
- W = Wild (adipose fin intact)

Marine Areas and Adults in Freshwater

CHIN = Chinook/King COHO = Coho/Silver CHUM = Chum/Dog

PINK = Pink/Humpy

SOCK = Sockeye/Red

Jacks in Freshwater, Willapa Bay (area 2-1) and Grays Harbor (area 2-2). CHIN JACK = King jacks or Chinook jacks (12 to less than 24 inches) COHO JACK = Silver jacks or Coho jacks (12 to less than 20 inches)

Salmon caught under landlocked salmon rules should **not** be recorded.

Immediately after retaining a salmon and before fishing again, record catch information in ink.

DUNGENESS CRAB Did you fish for Crab? X Yes __

Do Not Record Released Crab

Three male Dungeness crab kept from Hood Canal on July 19 would be entered as:

MARINE AREA	MONTH	DAY	CHECK (√) ONE BOX FOR EACH CRAB KEPT		CRAB KEPT PER DA		
12	7	19	1	1	1		

When you purchase a Puget Sound Dungeness crab endorsement you will be issued a Catch Record Card for the summer reporting period which runs through Labor Day. Catch Record Cards for the winter period which begins the day after Labor Day are available on August 15. All Puget Sound Dungeness crab kept are required to be recorded on your Catch Record Card immediately after capture and before fishing again. Record catch information in ink. Be sure to make a check mark for each crab kept. The check mark is used by field enforcement officers to ensure each crab kept is immediately recorded. At the end of the fishing trip, or prior to moving to a new marine area, enter the total number of check marks in the **CRAB KEPT PER DAY** column. The number should equal the number of checkmarks on that line.

A \$10.00 penalty will be added to the cost of your next Puget Sound crab endorsement if you fail to either return your cards by mail or report your catch information on the Internet (https://fishhunt.dfw.wa.gov) by the deadlines printed on the card.



REMINDER!

Return your Catch Record Cards by the date printed on the card "With or Without Catch"

WDFW CRC Unit, PO Box 43142, Olympia, WA 98504-3142

For more information regarding the purpose of the crab Catch Record Card, how the catch information is used, and the public's role in providing the necessary data, please visit our webpage at https://wdfw.wa.gov/fishing/shellfish/crab/crc.html.

Catch Record Card Codes

				_	
Pug	et Sound Region	Colu	ımbia River Region	Coa	stal Region
824	Baker River		Abernathy Creek	305	Bear River (Pacific Co.)
	Baker Lake	508	Big White Salmon River	386	Big River (Clallam Co.) Black River (Thurston Co.)
	Berry Creek	507	Blŭe Creek (Lewis Co.) Cedar Creek (Clark Co.)	706 398	Bogachiel River
7/18	Big Quilcene River Big Soos Creek	552	Chelan River	400	Bogachiel River Calawah River
708	Burley Creek (Kitsap Co.)	515	Chinook River	308	Cedar Creek (Grays Harbor Co.)
710	California Creek	555 517	Cispus River	311 312	Cedar Creek (Jellerson Co.)
866	Canyon Creek (Stillaguamish Sys.)	517	Coal Creek (Cowlitz Co.) Columbia R. Buoy 10 to Rocky PtTongue Pt. line Columbia R. Rocky PtTongue Pt. line to Longview Br.	312 317	Cedar Creek (Grays Harbor Co.) Cedar Creek (Jefferson Co.) Cedar River (Pacific Co.) Chehalis R. below Black R. Chehalis R. above Black R. Chehalis River, South Fork
	Capitol Lake	521	Columbia R. Rocky PtTongue Pt. line to Longview Br.	315 319	Chehalis R. above Black R.
	Carbon River Cascade River	523	Columbia IV. Longview Dr. to 1-5 Dr.	392	Clearwater River
	Chambers Creek	525 527	Columbia R. I-5 Br. to Bonneville Dam Columbia R. Bonneville to The Dalles Dam	392 321 408	Cloquallam Creek Cook Creek
	Clallam River	529	Columbia R. The Dalles to John Day Dam	408	Cook Creek Conglis Divor
722	Curley Creek (Kitsap Co.)	531	Columbia R. John Day to McNary Dam Columbia R. McNary Dam to Hwy. 395 Br. at Pasco	339 402	Copalis River Dickey River (Clallam Co.) Elk River (Grays Harbor Co.)
	Dakota Creek (Whatcom Co.) Deep Creek (Clallam Co.)	533 534	Columbia R. Michary Dam to Hwy. 395 Br. at Pasco	342	Elk River (Grays Harbor Co.)
728	Deschutes River	534 535	Columbia R. Hwy. 395 Br. to I-182 Br. Columbia R. I-182 Br. to Old Hanford townsite towers	342 345 350	Goodman Creek (Jefferson Co.) Hoh River below Oxbow Camp
732	Dewatto River	536	Columbia R. Old Hanford townsite towers to Priest Rapids		ground boat launch
	Dosewallips River	537 539	Columbia R. Priest Rapids to Wanapum Dam	348	Hoh River above Oxbow Camp
	Duckabush River Dungeness River	541	Columbia R. Wanapum to Rock Island Dam Columbia R. Rock Island to Rocky Reach Dam	352	ground boat launch Hoh River, South Fork
	Green/Duwamish River (King Co.)	543	Columbia R. Rocky Reach to Wells Dam	352 355	Hodulam River
752	Hoko River	545 557	Columbia R. Wells to Chief Joseph Dam	358	Humptulips River (below forks) Humptulips River, East Fork
754	Kennedy Creek	561	Coweeman River Cowlitz R, below Mayfield Dam	361 362 323 367	Humptulips River, East Fork
	Lake Sammamish	559	Cowlitz R. below Mayfield Dam Cowlitz R. above Cowlitz Falls Dam and Lake Scanewa	323	Joe Creek
	Lake Washington Little Quilcene River	580	Deep River (Wahkiakum Co.)	367	Johns River
	Lyre River	556 618	Delemeter Creek Drano Lake	369 371	Kalaloch Creek Moclips River
770	McAllister Creek (Thurston Co.)	583	Elochoman River mouth to Foster Rd. Bridge	373 375	Mosquito Creek (Jefferson Co.)
778	Minter Creek (Pierce/Kitsap Co.)	584	Elochoman River Foster Rd. Bridge to West Fork	375 379	Naselle River
	Morse Creek (Clallam Co.)	586	Entiat River Germany Creek	3/9	Nemah River, North (below Nemah Hatchery), Middle, and South
	Nisqually River Nooksack River (below North Fork)	589 556	Goble Creek	378	Nemah River, North (above
790	Nooksack River, North Fork	592	Grande Ronde River	325	Nemah Hatchery)
788	Nooksack River, Middle Fork	594	Grays River mouth to Barr Rd. Bridge	389	Newaukum River Niawiakum River
792	Nooksack River, South Fork	595 596	Grays River Barr Rd. Bridge to South Fork Grays River, West Fork	382	North River
8/0	Pilchuck Creek (Stillaguamish Sys.) Pilchuck River (Snohomish Sys.)	597	Grays River East Fork	388	Ozette River Palix River
804	Puyallup River	565 566	Green R. (Cowlitz Co.) mouth to Toutle Hatchery rack site	325 389 382 388 390 394 370 404 327	Queets River
810	Pysht River	566 598	Green R. (Cowlitz Co.) Toutle Hatchery rack sité upstream Hamilton Creek	370	Quigg Lake (Grays Harbor Co.) Quillayute River Quinault Lake
	Quilcene River (Big Quilcene River)	672	Icicle River (Creek)	404 327	Quillayute River
842	Raging River	604	Kalama River mouth to Modrow Bridge Kalama River Modrow Bridge to upper salmon hatchery	410	Quinault R, Lower (below L.
816	Salt Creek (Clallam Co.) Samish River	603 602	Kalama River Modrow Bridge to upper salmon hatchery	440	Quinault, not Cook Cr.)
	Sauk River	607	Kalama River upper salmon hatchery upstream Klickitat River below #5 fishway	412 414	Quinault R, Upper (above L. Quinault) Raft River
	Sekiu River	608	Klickitat River above #5 fishway	414 377	Salmon Creek (Pacific Co.) Salmon River (Jefferson Co.)
830	Skagit River Skokomish River (Mason Co.)	567	Lacamas Creek (Lewis Co.) Lake Scanewa (Reservoir)	396	Salmon River (Jefferson Co.)
844	Skykomish River (below forks)	559 670	Lake Wenatchee	329A	Satsop River, below forks & East Fork Satsop River, (ADA site)
846	Skykomish River, North Fork	611	Lewis River (below East Fork)	331 333	Satsop River, Middle and West Forks
848	Skykomish River, South Fork	613	Lewis River, East Fork	333 384	Skookumchuck River Smith Creek (Pacific Co.)
	Snohomish River	615 661	Lewis River, North Fork Little Washougal River	406 418	Sol Duc River
748	Snoqualmie River Soos Creek (Big Soos Creek)		Mayfield Lake (Reservoir)	418	Sooes River (Clallam Co.)
876	Stillaguamish River (below forks)	621	Methow River	364 419	Stevens Creek Van Winkle Creek (Gravs Harbor Co.)
872	Stillaguamish River, North Fork	624	Mill Creek (Cowlitz Co.) Mill Creek (Lewis Co.) Okapona Bive	420	Waatch River
	Stillaguamish River, South Fork	021	Okanogan River	424 422	Willapa River Willapa River, South Fork
	Suiattle River Sultan River	569	Olequa Creek (Lewis Co.) Palouse River (Whitman Co.)	380	Williams Creek
	Tahuya River	652 632	Rock Creek (Skamania Co.)	335	Wishkah River Wishkah River (ADA site)
856	Tokul Creek		Roosevelt Lake (Lake Roosevelt)	335F 337	Wynoochee River
	Tolt River	549 635	Roosevelt Lake (Lake Roosevelt) Salmon Creek (Clark Co.)	551	Ť
	Union River Wallace River	629 638	Similkameen River Skamokawa Creek	4	Marine Area Codes
	Whatcom Creek	640	Snake R. below Ice Harbor Dam	1 2	Ilwaco Westport-Ocean Shores
	White (Stuck) River	642	Snake R. Ice Harbor to Lower Monumental Dam	2-1	Willapa Bay
862	Woods Creek	644	Snake R. Lower Monumental to Little Goose Dam	2-2	2 Grays Harbor
		646 648	Snake R. Little Goose to Lower Granite Dam Snake R. Lower Granite to WA/ID state line, Clarkston		W Westport Boat Basin
		650	Snake R. upstream of the WA/ID state line, Clarkston	3 4	LaPush Neah Bay
		571	Tilton River	5	Sekiu and Pillar Point
1		657 573	Touchet River Toutle River (below forks)	6	East Juan de Fuca Strait
		575	loutle River, No. Fork	7 8-1	San Juan Islands Deception Pass, Hope Island,
		577	Toutle River, So. Fork	0-1	and Skagit Bay
1		653 659		8-2	Ports Susan and Gardner
		667	Washougal River mouth to WDFW Co. Line Access Site	9	Admiralty Inlet
1		668	Washougal River WDFW Co. Line Access Site upstream	10 11	Seattle-Éremerton Tacoma-Vashon Island
		665	Washougal River, North and West Forks	12	Hood Canal
			Wenatchee River Wind River below Shipherd Falls	13	South Puget Sound
1		677	Wind River above Shipherd Falls		See map and descriptions in the
		690	Yakima River	N	Marine Section for area definitions.

Definitions of Terms used throughout the Pamphlet

Adult Salmon In freshwater and Marine Areas 2-1 and 2-2, Chinook 24" or more in length; coho 20" or more in length; and pink, chum, and sockeye salmon 12" or more in length, are adults.

Angling (Hook & Line Fishing) Fishing for personal use (not for sale or barter) with a line attached to a pole capable of being held in hand while landing fish, or a hand-operated line without a rod or reel.

Annual Limit The number of fish that may be taken, statewide, during the license year (April 1-March 31).

Anti-Snagging Rule Except when fishing with a buoyant lure (with no weights added to the line or lure), or trolling from a vessel or floating device, terminal fishing gear is restricted to a lure or bait with one single-point hook. Hooks must measure %" or less from point to shank, and must be attached to or below the lure or bait. Weights may not be attached below or less than 12" above the lure or bait.



Bait Anything that attracts fish or shellfish by scent and/or flavor. This includes any device made of feathers, hair, fiber, wood, metal, glass, cork, leather, rubber, or plastic, which uses scent and/or flavoring to attract fish or wildlife.

Bass When used in the fishing pamphlet, the term "bass" includes largemouth and smallmouth bass.

Bottomfish Includes Pacific cod, Pacific tomcod, Pacific hake (or whiting), walleye pollock, all species of flatfish (dabs, sole, and flounders except Pacific halibut), lingcod, ratfish, sablefish, cabezon, greenling, buffalo sculpin, great sculpin, red Irish lord, brown Irish lord, Pacific staghorn sculpin, wolfeel, giant wrymouth, plainfin midshipman, all species of shark, skate, rockfish, rattail, and surfperches (all saltwater perch are surfperch) excluding shiner perch.

Buoyant Lure A lure that floats on the surface of fresh water when no additional weight is applied to the line or lure, and when not being retrieved by a line.

Bow-and-Arrow Fishing Taking fish with a line attached to an arrow and propelled by a bow. Does not include the use of crossbows.

Catch-and-Release Fishing A type of fishing where all of the fish caught are immediately released back into the water.

Chumming Scattering feed or other materials to attract fish to a location.

Closed Waters A body of water where fishing is prohibited.

Col. R. Salmon/Steelhead Endorsement Waters requiring a Columbia River Salmon and Steelhead Endorsement when fishing for salmon or steelhead.

Daily Limit The maximum number or pounds of fish, shellfish, or seaweed of the required size of a given species or combination of species which a person may retain in a single day.

Descending Device A device used for the rapid descent or recompression of fish. A descending device must be onboard <u>vessels</u> and rigged for immediate use when fishing for or possessing mALIBUT or BOTTOMFISH. See <u>wdfw.wa.gov/fishing/bottomfish/rockfish/mortality.html</u> for more information.

Designated Harvester Companion Card This card allows the licensed person with a disability to receive assistance from another licensed individual for fishing or harvesting shellfish. The designated harvester companion must have their license and the Designated Harvester Companion Card in their possession when assisting the person with a disability.

Emergency Rule (RCW 34.05.350) A rule filed by an agency when the agency determines that immediate action is necessary to change a permanent rule

Fathom Line (20 or 30) It is unlawful to fish for or possess bottomfish or lingcod seaward of a line approximating 20 or 30 fathoms when fathom restrictions are in place.

Finfish Fish not defined as shellfish.

Fly A lure on which thread, feathers, hackle, or yarn cover a minimum of half of the shank of the hook. Metallic colored tape, tinsel, mylar, bead eyes, foam, rubber, and metal wire/tape may also be used as an integral part of the design of the fly pattern.

Fly Fishing Only In "Fly Fishing Only" waters, an angler may use only the following tackle: up to 2 flies, each with a barbless single-point hook, not to exceed ½" from point to shank, and a conventional fly line or conventional "Tenkara" fly line.

Other line may be used for backing or leader if attached to conventional "Tenkara" fly line or at least 25 feet of conventional fly line. Anglers may not use fixed spool reels, bait, or weight attached to the leader or line. Only knotless nets may be used to land fish.

An angler with a disability, who has been issued a special use disability permit and has it in their possession, may fish in "Fly Fishing Only" waters with spin casting gear, with a casting bubble, and may use an electric motor while fishing on "Fly Fishing Only" lakes where fishing from a boat is allowed. All other restrictions listed above still apply.

Food Fish Includes forage fish, halibut, bottomfish, common carp, shad, tuna, mackerel, salmon, and sturgeon.

Forage Fish Includes anchovy, sand lance, herring, sardine, and smelt.

Forage Fish Cast Net A section of netting (maximum mesh size is 1" stretched mesh) no larger than 10' in diameter with retrieval cord. May only be used in Marine Areas 1-4. May only be used for anchovy and sardine.

Forage Fish Dip Net A section of netting (maximum mesh size is 5/6" stretched mesh) distended by a rigid frame not exceeding 36" across and directly attached to a rigid handle. May only be used for forage fish or squid.

Forage Fish Jig Gear Jig gear may have up to three treble hooks or nine single-point hooks, not to exceed %" between point and shank. May only be used for forage fish or squid.

Frozen Fish or shellfish that are hard frozen throughout.

Fresh Fish or shellfish that are refrigerated, iced, salted, or surface glazed.

Freshwater Area Those waters within any freshwater river, lake, stream, or pond. On the bank or within 10 yards of any freshwater river, lake, stream, or pond. On or within any boat launch, ramp, or parking facility associated with any freshwater river, lake, stream, or pond.

Gaffing Attempting to take fish by impaling fish with a hook attached directly to a pole or other device.

Game Fish Includes steelhead, bass, burbot (freshwater ling), catfish, crappie, grayling, northern pikeminnow, peamouth chub, yellow perch, tiger muskie, sucker, sunfish, grass carp, trout (including kokanee, and Dolly Varden/bull trout), landlocked salmon (Chinook, coho or Atlantic), walleye, and whitefish.

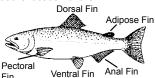
Handling Rules

Freshwater: It is unlawful to totally remove salmon, steelhead, or Dolly Varden/bull trout from the water if it is unlawful to retain those fish, or if the angler subsequently releases the salmon, steelhead, or Dolly Varden/bull trout.

Marine Area 2-2: It is unlawful to totally remove salmon from the water if it is illegal to retain those fish, except anglers fishing from boats 30 feet or longer as listed on either their state or Coast Guard registration are exempt.

Marine Areas 5-13: It is unlawful to bring wild salmon or a species of salmon <u>aboard</u> a vessel if it is unlawful to retain that salmon ("aboard" means inside the gunwale of a vessel).

Hatchery Salmon Means a Chinook or coho with a clipped adipose fin and having a healed scar at the location of the fin.



Hatchery Steelhead or Trout Means a steelhead or trout with a clipped adipose or ventral fin and a healed scar at the location of the clipped fin.

Head of a Fish Forward of the rear margin of the gill plate.

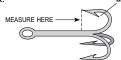
Hook A hook may be single-point, double, or treble. See Freshwater or Marine Area gear rules for limitations.

Barbless A hook from which all barbs have been deleted when manufactured, filed off, or pinched down.

Single-Point A hook with only one point.

Double A hook with two points on a common shank.

Treble A hook with three points on a common shank.



In a Wild State Population of animals referred to as naturally reproducing within the state.

In the Field or In Transit Anywhere other than at an ordinary residence. Dockside fish cleaning facilities, boat ramps, and cold storage lockers are considered in the field.

Internal Combustion Motors Prohibited Fishing from a floating device with an internal combustion motor attached is not allowed repardless of whether the motor is in the water

combustion motor attached is not allowed regardless of whether the motor is in the water or not.

Jack Salmon Chinook and coho salmon that return at a younger age than most members of their species. For freshwater and in Willapa Bay (area 2-1) and Grays Harbor (area 2-2), a jack salmon is a Chinook less than 24" in length or a coho less than 20" in length.

Juvenile Only Waters open for fishing only to youth under 15 years of age.


Definitions of Terms used throughout the Pamphlet

Kokanee Freshwater resident sockeye salmon. Where the sea-run (sockeye) and the resident (kokanee) forms occur together, refer to the Special Rules for the size differences between kokanee and sockeye.

Landlocked Salmon Rules In waters where landlocked salmon rules apply, salmon are regulated as trout. Seasons, daily limits, and size restriction rules for landlocked salmon are identical to the rules for trout in the same water. The angler's combined catch of salmon and trout applies toward the trout limit. A Catch Record Card is not required to retain salmon in these waters.

License Year April 1-March 31 both dates inclusive.

Length The shortest distance between the tip of the nose and the extreme tip of the tail, measured while the fish is laying on its side on a flat surface with its tail in a normal position.



Length, Fork Fork length is defined as the distance from the tip of the nose to the fork in the tail. This measurement is used only for sturgeon.



Lure A manufactured article, complete with hooks, constructed of feathers, hair, fiber, wood, metal, glass, cork, leather, rubber, or plastic, which does not use scent and/or flavoring to attract fish.

Marine Area Those waters contained within the boundaries of Washington State, within Puget Sound, Hood Canal, the Strait of Juan de Fuca, the San Juan Islands, the Strait of Georgia, and the Pacific Ocean, including estuaries seaward of the river or stream mouth (see Mouth definition).

Maximum Size (max. size) The largest size of fish or shellfish that may be kept. For fish, the maximum size refers to the length.

Minimum Size (min. size) The smallest size of fish or shellfish that may be kept. For fish, the minimum size refers to the length.

Motors Prohibited Fishing from a floating device with a motor attached is not allowed regardless of whether the motor is in the water or not.

Mouth Unless otherwise defined, the mouth of a stream, river, or slough is a line projected between the outermost uplands at the mouth. Outermost uplands are those lands not covered by water during ordinary high water.

Night Closure When a night closure is in effect, fishing is closed from one hour after official sunset to one hour before official sunrise. Official sunrise and sunset times can be found at: http://aa.usno.navy.mil/data/docs/RS_OneDay.php.

Ordinary Residence A residential dwelling where a person normally lives, with associated features such as address, telephone number, utility account, etc. A motorhome or camper parked at a campsite is not considered to be an ordinary residence.

Other Food Fish When used in this pamphlet, this refers to species which occur in our waters irregularly, usually in coastal areas during the summer months and includes opah, swordfish, striped marlin, dolphinfish, barracuda, white sea bass, bonito, yellowtail, and pomfret.

Possession Limit The number of daily limits allowed to be kept in the field or in transit.

Processed Fish or shellfish that have been subjected to heat (including kippering, smoking, canning, and boiling).

Puget Sound All saltwater areas east of the Bonilla-Tatoosh line, outside the mouth of any river or stream, including the Strait of Juan de Fuca, Strait of Georgia, Hood Canal, and all bays and inlets.

Quota Salmon, halibut, sturgeon, and some shellfish are managed by allocations in many areas. These fisheries close when the allocations have been taken.

Rake A smelt or herring rake is any device designed to be drawn through the water to impale fish, but does not include forage fish jigger gear.

Release Wild Chinook, Coho, Steelhead, or Trout Means wild Chinook, coho, steelhead, or trout may not be kept; only hatchery fish of the designated species may be kept. (See Wild Chinook and Coho and Wild Steelhead and Trout definitions).

Relic Shell A relic (dead) shell from an animal which died of natural causes and contains no meat or soft parts. A relic shell may be from a classified species of shellfish or from an unclassified freshwater or marine invertebrate. Oyster shells may never be considered a relic shell.

Resident A person who has maintained a permanent place of abode within the state for at least 90 days preceding license purchase, who has established by formal evidence (e.g., a driver's license and voter registration) an intent to continue residing in the state, and who is not licensed to hunt or fish as a resident in another state

Salmon Includes Chinook, coho, sockeye, chum, pink, and Atlantic salmon.

Salmonids Fish of the family salmonidae, includes: salmon, trout, and whitefishes.

Seaweed Marine species of algae (such as kelp, rock weed, and sea lettuce) and seagrasses (such as eelgrass).

Selective Gear Rules Only unscented artificial flies or lures with one single-point, barbless hook are allowed. Up to a total of three artificial flies or lures, each containing one single-point, barbless hook may be used. Bait is prohibited; fish may be released until the daily limit is retained. Only knotless nets may be used to land fish except where specifically allowed under Special Rules for individual waters. If any fish has swallowed the hook or is hooked in the gill, eye, or tongue, it should be kept if legal to do so.

Shellfish Includes Dungeness, red rock, king, and box crab; razor clams, and all other marine clams existing in a wild state; oysters, geoducks, shrimp, California sea cucumbers, sea urchins, scallops, goose barnacles, cockles, mussels, squid, octopus, and crawfish.

Shoreline Fishing Fishing from shore or a structure affixed to the shore or by wading in the water.

Snagging Attempting to take fish with a hook and line in such a way that the fish does not voluntarily take the hook(s) in its mouth. In freshwater, it is illegal to possess any fish hooked anywhere other than inside the mouth or on the head

Spear Fishing Attempting to take fish by impaling the fish on a shaft, arrow, or other device.

Stationary Gear Restriction The line, weight, lure, or bait must be moving (not stationary) while in the water.

Steelhead A sea-run rainbow trout 20" in length and over.

Stretch Measure The distance between the inside of one knot to the outside of the opposite vertical knot of one mesh when the mesh is stretched vertically.

Trolling Fishing from a vessel that is underway and under power.

Trout When used in this pamphlet, the term "trout" includes rainbow trout, brook, brown, cutthroat, tiger, golden, lake trout, Dolly Varden/bull trout, and grayling. Waters where Landlocked Salmon Rules apply, landlocked Chinook, coho, and Atlantic salmon are also included.

Unclassified Marine Invertebrates

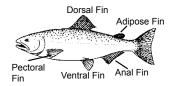
Invertebrates not listed in the shellfish definition, such as snails, nudibranchs, shore crabs, graceful crabs, sand dollars, starfish, white and red sea cucumbers, limpets, chitons, etc.

Unclassified Marine Fish Species that are not classified as Game Fish or Food Fish by the Department and are rarely caught by anglers. Unclassified Marine Fish are not listed in this pamphlet as salmon, trout, tuna, mackerel, forage fish, sturgeon, halibut, or Other Food Fish. These species include ocean sunfish, and most species of fish found in tidepools.

WDFW An acronym for Washington Department of Fish and Wildlife.

Whitefish Gear Rules Fishing gear is restricted to one single-point hook, maximum hook size 3/16" point to shank (hook size 14), and bait is allowed

Wild Chinook and Coho Wild Chinook and coho have an unclipped adipose fin.



Wild Steelhead and Trout Wild steelhead and trout have unclipped adipose and ventral fins.

Other General Information




Sportfishing Rule Development

For information on upcoming sportfishing rule development, please visit our website at https://wdfw.wa.gov. The website will have information on the schedule, how you can participate, and the types of rule changes we will be considering. In addition, you can sign up to receive fishing rule changes and regulatory focused news releases at https://wdfw.wa.gov/lists/.

Fish Tagging Notice

Researchers throughout the state have released fish including sturgeon, with PIT tags (small glass-encased microchips) injected into the muscle just behind the top of the head. The tag doesn't need to be returned, but check for the presence of a tag if the fish is to be consumed.



Several state and federal agencies (including WDFW), universities and Indian tribes also have released salmon, steelhead, sea-run cutthroat trout, and various marine fish species with small acoustic tags in their body cavities. These tags transmit signals that are picked up by special receivers, allowing fishery managers to track the fish. Anglers who find a tag while cleaning their catch should call (360) 902-2700 to report the tag number, species of fish, date and location of their catch.

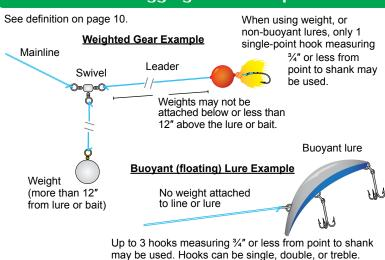


acoustic tag

Special Use Permit

Anglers with "WDFW Disability Status" (see page 7) may apply for a "Special Use Permit" to accommodate their fishing activities. Special Use Permits are customized on a case by case basis to the individual's particular need. For more information, go to: wdfw.wa.gov/accessibility/special_use.html

Anti-Snagging Rule Examples



Prohibited Aquatic Species

It is illegal to transport, introduce, or use prohibited aquatic animal and plant species, unless specifically authorized. WDFW encourages citizens to be vigilant in preventing the introduction or spread of prohibited and other non-native species. To report sightings and learn more about what you can do, please call toll free 1-888-WDFW-AIS. For more information on Aquatic Invasive Species, go to https://wdfw.wa.gov/ais.

Co-Management

Washington's natural resources are managed cooperatively by the state of Washington and Indian tribes, whose rights were established in treaties signed with the federal government in the 1850s. In those treaties – considered the "supreme law of the land" under the U.S. Constitution – the tribes reserved rights to hunt, fish and gather shellfish and plants in traditional harvest areas.

In Washington, there are 29 federally recognized Indian tribes. Each has hunting and fishing rights within their reservations. Of these tribes, 21 also possess off-reservation hunting and fishing rights. Two tribes in Oregon and one in Idaho also have treaty-reserved rights to hunt and fish in the state.

These tribes and the state consult through a variety of co-management forums to develop joint natural resource management agreements through a shared commitment to meet one another's objectives. The long-term health of natural resources depends on the tribes and state working cooperatively to achieve common goals.

For more information on the tribes, visit the Governor's Office of Indian Affairs at https://www.goia.wa.gov/.

Tribes that have off-reservation treaty rights in Washington:

Hoh
Jamestown
S'Klallam
Lower Elwha
Klallam
Lummi
Makah
Muckleshoot
Nisqually
Nooksack

Port Gamble S'Klallam Puyallup Quileute Quinault Sauk-Suiattle Skokomish Squaxin Island Stillaguamish Suquamish Swinomish Tulalip Upper Skagit Yakama Nez Perce (Idaho) Umatilla (Oregon) Warm Springs (Oregon)

License Suspensions and Property Forfeitures

Washington State's Fish and Wildlife Enforcement Code (Revised Code of Washington Chapter 77.15) requires the **mandatory** suspension of a person's fishing privileges, for up to five years, if a person is convicted of one of the following violations:

- assaulting a Fish and Wildlife Enforcement Officer, or an employee or agent of the Department performing official duties
- · first degree waste of fish and wildlife
- · harvesting endangered fish or wildlife
- · unlawfully purchasing or using a license

In addition, repeat offenders (any person with three convictions for any kind of violation within ten years) receive a mandatory two-year suspension of all fishing and hunting privileges. The law treats an uncontested notice of infraction, a finding of "committed" on an infraction, or a guilty plea as a conviction that will count toward a potential suspension. You will permanently lose your fishing and hunting privileges if you hunt or fish on a suspended license or face a lifetime or longer term suspension if a violation demonstrates a willful or wanton disregard for the conservation of fish or wildlife. Furthermore, property that is used to violate any fishing and hunting regulations, or that is held with the intention of committing a violation, may be seized for evidence and may ultimately be forfeited to the state.